

PROJECT/PROGRAMME PROPOSAL TO THE ADAPTATION FUND

PART I: PROJECT/PROGRAMME INFORMATION

Project/Programme Category Country/ies Title of Project/Programme	 Small Sized-Project/Programme Indonesia Strengthening the Adaptive Capacity of Coastal Village Communities in Supporting Food Security as a Response to Climate Change Through Stakeholder Elaboration Actions in
Type of Implementing Entity Implementing Entity Executing Entity/ies Amount of Financing Requested	West Sulawesi Province : National Implementing Entity : Kemitraan (Partnership for Governance Reform) : Konsorsium Garis Biru : 970,503 (in U.S Dollars Equivalent)

Project / Programme Background and Context:

- 1. The problem to be overcome is the increasing vulnerability of fishermen's livelihood sources in the Coastal Village due to the impact of climate change that has hit the coastal landscape in the Mamuju Regency, Majene Regency, and Polewali Mandar Regency, West Sulawesi Province. This situation threatens the sustainability of fishermen's livelihoods and food sources in the project location. Fishermen must study the phenomena of climate change they are facing and adapt to the impacts of climate change to continue to maintain the sustainability of their livelihood systems. Currently, the adaptation strategy to the impacts of climate change carried out by the community in the Project location is still very limited. Based on the context and problems found in the 9 Project Villages, a solution was formulated to strengthen the adaptive capacity of coastal village communities in supporting food security as a response to climate change through Stakeholder Elaboration Actions in West Sulawesi Province.
- 2. Climate change has an impact on the condition of natural resources and the socio-economic conditions of fishermen's households in the project location. The impact on natural resources is in the form of changes in fish seasons and changes in wind patterns (Ansaar.2019). In addition, there have also been a series of disasters due to climate change, such as tidal flooding and abrasion, including river sedimentation. The disaster process is influenced by changes in weather, sea surface temperature, high waves, and extreme weather intensity.
- 3. The socio-economic impact of fishermen's households is an indirect impact of climate change. This impact is preceded by changes in wind patterns and changes in fish seasons that affect fishing activities. As a result of these changes, fishermen find it difficult to determine the location and season of catching and the increased risk of going to sea (Ansaar.2019). The social impact of tidal flooding, abrasion, and river sedimentation is the disruption of the community's clean water sources.
- 4. Climate change also affects people's psychological well-being. Climate change is harmful to physical health, mental health, and social relationships from exposure to extreme weather events. The effects of climate change can provide increased anxiety. Climate change affects human awareness in responding to the surrounding conditions. The response will also have implications for relationships in interaction and their livelihood systems.

Socio-Economic in 9 Project Location Villages

5. The people of West Sulawesi (dominantly the Mandar Tribe), especially those in the Polewali Mandar,

Majene, and Mamuju districts are known as sailors, with a distinctive fleet called the Sandeq Boat. They (read: Mandar people) are known as master sailors with many life philosophies related to the sea. All boat bows are deliberately directed towards the sea, this is related to the belief that they must always be ready to go to sea. In Alimuddin (2013; 23-24), today's developments bring about changes among the coastal communities of Mandar, which are caused by the changing environmental context.

6 Fisheries Sector is one that contributes to the revenue for the economy in 3 districts locus project. Based on BPS data in 2021, the fishing production of 3 locus districts reached 53,839.49 tons, the largest in Polewali Mandar Regency reached 25,243.76 tons, Mamuju Regency 20,765.73 tons and Majene Regency reached 7,830 tons. Fish catch type is dominated by Tuna, Skipjack tuna, Mackarel tuna, Mackerel scad, Grouper fish and Fying fish. However, this sector is one of the most affected by the impacts of climate change.

Type of	District	Mamuju		District Polewali Ma	andar	District Majene			
information	Tadui	Bambu	Galeso	Patampanua	Tonyaman	Maliaya	Mekatta	Lombong	Malunda
Number of Populati	on								
Male (person)	1.866	2.226	1.584	3.779	3.404	1.104	1.154	1.075	1.487
Female (person)	1.791	2.146	1.638	3.717	3.353	1.057	1.098	1.075	1.392
Number of fishery b	oats								
Small boat/jukung (1 person)	174	unit	5 unit		27 unit	163 unit			
Outboard Motor boat (*Min 2 person)	593	unit		70 unit		97 unit			
Number of Fisherman (Estimated by Boats)	1360 p	person	145 person 233 person		357 person				
Type of fish catch (Dominan)	Tuna, Skipjack, Cob, Kite, Fragile and Flying Fish								
Production of marine sifheries	913.5	1 ton	7	70.34 ton	1122.93 ton		763	3.9 ton	

- 7. There is a decrease in the catch of marine fish from year to year. In 2020, the total catch reached 78.79 million tons, this number decreased when compared to 2018 and 2019 when they reached 84.51 million tons and 80.09 million tons respectively (FAO, 2022). Of the total production, Indonesia contributes up to 8%, the percentage is in 2nd position after China, 15% (FAO, 2022). From 2018 to 2020, Indonesia's total production stagnated but experienced a downward trend, in 2018 the total production was 6.71 million tons, in 2019 was 6.56 million tons, and in 2020 it fell to 6.43 million tons (FAO, 2022). This condition is in line with what Gaol et al (2012) said.
- Fishermen in the project location villages are small fishermen, the majority of whom are only equipped 8. with a simple fleet of boats, makeshift fishing gear, and fishing activities based on local knowledge and experience. This condition certainly aggravates fishermen in facing climate change. i) It is difficult to determine the fishing area
- Like fishermen in other areas, fishermen in the project villages also have certain catch areas where they fish for many years. However, observations show that climate change has a major impact on changes in fish migration. In 9 project location villages, traditional fishermen who still rely on local knowledge and experience alone experience problems in determining the catch area. So far, the knowledge used in determining the location of the catch is no longer valid, this is then exacerbated by the fleet that uses only small boats (Sandeg) and simple fishing gear. This condition causes fishermen to find it difficult to determine the location of the catch, even though they have moved locations.

ii) It is difficult to determine the fishing season

10. Fishermen decide when to go to sea based on experience, where generally the fishing season is considered to be from April to August or the east wind season. However, climate change has an impact on determining the fishing season for fishermen, and the calculation of fishing time is no longer valid. This of course causes losses for fishermen, both in terms of the reduced number of catches and increasing production or operational costs.

iii) Increased risk of fishing activities 11. Climate change threatens the socioeconomic conditions of fishermen, including the increased risk of going to sea due to the threat of increasing storms and extreme waves (Diposaptono. 2009:102). In the Makassar Strait, including fishing areas for fishermen in West Sulawesi and its surroundings. Extreme waves and strong winds are a threat that often comes when the west and rainy seasons arrive. This threat is often experienced by fishermen at the project site so the activity of catching fish for Terpak must be stopped. Moreover, boats and fishing facilities cannot yet be said to be able to face storms or big waves.

iv) Declining water quality of the population

12. In addition to having an impact on fishing activities, at the project location, the coastal community's water sources are not only obtained from wells but also taken from rivers which are located not far from their residential areas. The results showed that the quantity and quality of the water



obtained decreased. In the dry season, the quantity decreases, while in the rainy season the water quality is not good, especially from river flows. The decline in water quality can be seen in the color that turns cloudy due to prolonged rain.

Development Level in West Sulawesi

- 13. West Sulawesi Province is part of the SULU Sulawesi Marine Ecoregion & Triangle Coral Reef, with a coastline of 617.5 km. These conditions make the area of West Sulawesi has great marine and fishery potential. However, at present, these resources are under threat from a new source, namely global climate change which is expected to have a wider impact (IPCC, 2007b). The focus of development in the coastal sector of West Sulawesi can no longer be done in a business-as-usual way but encourages adaptive efforts as a form of response to the impacts of climate change.
- 14. The LongTerm Development Plan (RPJP) of West Sulawesi Province 2005-2025, aims at the development of natural resources and a sustainable environment. In the fisheries and marine sector, the direction of development is to: 1) increase the production and added value of the fishery and marine products such as seaweed, tuna, sea cucumbers, lobsters, and others; 2) increase the ability of fishermen in managing natural resources; and 3) reduced violations and destruction of coastal and marine resources.
- 15. West Sulawesi Province as one of the buffer zones for the National Capital (IKN), is expected to be able to support IKN from the aspect of natural resource potential, including the fisheries and marine sectors. Of course, future development efforts will face the challenges of climate change impacts.
- 16. Development efforts that are adaptive to climate change in West Sulawesi, are faced with the relatively low quality of human resources, especially poverty and malnutrition. Various modeling studies conducted have proven that poverty and child malnutrition or stunting are indirect impacts of climate change and further weaken household resilience in fulfilling food sources, especially fishing households. In the 3 districts where the project is located, they are ranked at the top in terms of poverty and stunting rates in the province of West Sulawesi. Even West Sulawesi Province ranks the second highest stunting rate in Indonesia after East Nusa Tenggara.

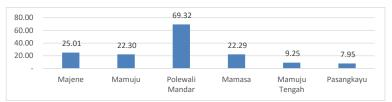


Figure 2 Poverty rate in West Sulawesi District (Thousand)

17. The poverty rate in the 3 project locations ranks in the top 3 out of 6 districts in West Sulawesi Province. Polewali Mandar Regency was the highest at 69.32 thousand people, Majene Regency 25.01 people and Mamuju Regency reached 22.30 people.

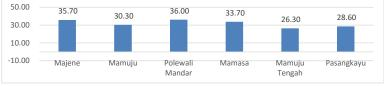


Figure 3 Percentage of Stunting in West Sulawesi District (%)

18. West Sulawesi Province ranks second with the highest stunting rate in Indonesia reaching 33.80%. In the 3 districts where the project is located, it ranks at the top of stunting cases. Polewali Mandar Regency reached 36%, Majene Regency reached 35.70% and Mamuju Regency reached 30.30%. Adaptive efforts to the impact of climate change are things that must be done at the project site, to increase community resilience in fulfilling household food.

Environment and Disasters in West Sulawesi

- 19. West Sulawesi Province is classified as an area that is vulnerable to disasters, including the impact of climate change. In the Spatial Plan Document (RTRW) of West Sulawesi Province, the 3 regencies where the project is located are inseparable from areas prone to landslides, floods, abrasion, earthquakes, and tsunami¹.
- 20. In the village where the project is located, Wonomulyo District, coastal abrasion is a routine disaster that hits the coast. Several handling efforts have been made by the government through the construction of embankments and breakwaters. However, his condition has not been able to withstand the impact of the high waves².
- 21. Meanwhile, in Malunda Sub-district, changes in natural conditions and disasters are also felt by the local community. Based on the results of Yudhicara's research (2011), most of the coastline of Malunda is prone to abrasion and³. The disaster process is influenced by changes in weather, sea surface temperatures, high waves and extreme weather intensity ekstrim.
- 22. The process of changing environmental landscapes in coastal areas is influenced by changes in weather, sea surface temperature, high waves, and extreme weather intensity. At the project location, several environmental changes were felt by the community, as follows:

i) Change of Fish Season

23. The results of the study describes if there is a condition where the temperature in the ocean changes, it can cause the fish to move to a safer place, and usually the fish only appear after seawater conditions return to normal. It was further explained that under certain conditions the fish obtained tended to be very few even though they had been at sea for days. In addition to changes in the process of rising seawater, changes in the level of saltiness or salt content of seawater, also include factors that cause the displacement of various animal species due to incompatibility of changing living conditions (Tauli-Corpuz, 2009: 36). This change in fish seasons greatly affects fishermen's income, considering that certain types or species of fish can usually only be caught in certain seasons, such as Tulisi' (a type of

¹ PERDA No 1 Tahun 2014 Tentang RTRW Provinsi Sulawesi Barat tahun 2014-2034
² https://www.mongabay.co.id/2020/04/03/abrasi-parah-kampung-mampie-dan-penyelamatan-penyu-terancam/

³ Yudichara.2011.Proses Abrasi di Kawasan Pantai Lombong, Majene, Sulawesi Barat.

Banjar), Balana and Manori fish⁴.

ii) Uncertain wind pattern

24. Fishermen in West Sulawesi generally understand that two wind seasons blow in the waters, namely the east and west winds. The results of the study explain that the east wind season usually lasts from April to August, while the west wind season lasts from September to January. However, these estimates have changed and become difficult for fishermen to predict. There are conditions where based on the experience and knowledge of fishermen, currently the east wind season blows, but when it comes to the sea, it turns out that the west wind appears. This endangers the safety of fishermen when they are at sea.

iii) Disaster and climate change impacts

25. Changes in climate patterns have an impact on the intensity of disasters in coastal areas such as high waves, tidal flooding and abrasion. At the project location, the disaster had an impact on damage to access to sea, public facilities such as coastal tourism, and community settlements⁵. Some simple adaptation efforts were carried out by the community by fortifying houses with sacks filled with sand and saving valuables, as a form of minimizing material losses due to disasters.

Type of Disaster	Danger area (ha)	Soul exposed	Infrastructure (IDR Billion)	Economic (IDR Billion)	Environment (ha)
Earthquake	34,231	352,652	797,109	556,202	0
Tsunami	4,288	49,789	119,109	8,914	8
Flood	28,014	211,394	682,788	673,05	279
Flash Flood	18,96	45,641	373,415	232,802	272
Landslide	342,695	81,228	582,62	1,902,733	34,308
Forest and land fires	96,370	0	0	1,077,073	14,243
Drought	397,308	550,145	0	2,165,149	99,483
Extreme weather	32,434	266,55	1,654,844	653,368	0
Extreme waves and abrasion	14,76	187,56	509,441	273,125	112
Covid 19	1,895	381,404	0	0	0
Liquefaction	29,610	263,207	571,484	461,081	578

Source: inarisk.bnpb.go.id

26. Based on BNPB's projection data, the level of losses from disasters that occur is very high, whether it's the lives that are exposed, physically, economically to the environment. As an example of the Extreme Wave and Abrasion Disaster, the level of economic loss in Mamuju district reached 273 billion rupiah, the affected people were 187,560 people, with physical loss of 509 billion rupiah. Table 3 data on the value of losses from the disaster impact of Polewali Mandar district

Type of Disaster	Danger area (ha)	Soul exposed	Infrastructure (IDR Billion)	Economic (IDR Billion)	Environment (ha)
Earthquake	26,534	662,27	653,628	431,202	0
Tsunami	1,904	34,211	36,84	3,188	1
Flood	24,587	413,783	1,133,291	623,775	89
Flash Flood	10,901	64,695	361,417	269,642	100
Landslide	128,895	89,804	509,178	3,161,742	7,885
Forest and land fires	62,697	0	0	1,128,024	5,821
Drought	144,893	964,032	0	2,293,370	13,333
Extreme weather	32,437	541,783	2,753,850	834,238	0
Extreme waves and abrasion	18,901	334,053	887,702	466,951	62
Covid 19	3,441	683,859	0	0	0
Liquefaction	32,082	626,121	983,086	501,680	355

Source: inarisk.bnpb.go.id

27. In Polewali Mandar Regency, the type of Extreme Wave and Abrasion Disaster has a projected economic loss of 466 billion rupiah, physical loss reaching 887 billion rupiah with the number of people exposed to 334,053 people

Table 4 data on the value of losses from the disaster impact of Majene district

Type of Disaster	Danger area (ha)	Soul exposed	Infrastructure (IDR Billion)	Economic (IDR Billion)	Environment (ha)
Earthquake	53,218	254,683	1,231,743	927,187	0
Tsunami	1,468	31,855	135,155	7,904	0
Flood	1,471	50,552	180,955	18,802	0
Flash Flood	3,318	7,270	45,426	53,899	33

⁴ Ansaar. 2019. Pola Adaptasi Nelayan Terhadap Perubahan Iklim di Desa Bambu Kecamatan Mamuju Kabupaten Mamuju. Balai Pelestarian Nilai Budaya Sulawesi Selatan. Makassar

⁵ https://www.mongabay.co.id/2020/04/03/abrasi-parah-kampung-mampie-dan-penyelamatan-penyu-terancam/

Landslide	84,667	96,324	206,777	1,069,214	3,544
Forest and land fires	46,806	0	0	761,065	3,571
Drought	40,786	298,750	0	310,376	8,273
Extreme weather	3,468	163,201	610,133	31,465	0
Extreme waves and abrasion	1,471	50,552	180,955	18,802	0
Covid 19	94	184,469	0	0	0
Liquefaction	3,077	102,158	323,958	28,881	1

- Sumber: inarisk.bnpb.go.id 28. In Majene Regency, for the type of Extreme Wave and Abrasion disaster, it has a projected economic loss of 18 billion Rupiah, physical loss of 180 billion Rupiah with the number of people exposed to as
- many as 50,552 people.29. The Project Villages in the 3 regencies, of course, cannot be separated from the projected losses from disaster events. Coastal village communities have to deal with environmental changes in terms of livelihoods plus vulnerability to disasters. Through this project, it is expected to be able to minimize losses experienced by rural communities, through an adaptation process so as to build resilience to climate and disasters.



Figure 4 Documentation of Climate Change Impact at the project site

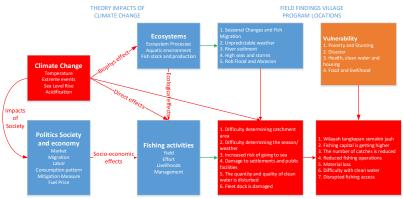


Figure 5 Ecological, Social Economic effects of Climate Change in Project Location

30. Description of community problems and vulnerability to climate change impacts that occur in the project location, the Blue Line Consortium encourages the strengthening of the adaptive capacity of coastal communities in supporting food security as a response to climate change through the Elaboration Action of the Parties in West Sulawesi Province.

Project / Programme Objectives:

- The main objectives of the Adaptation Fund project in West Sulawesi are:
- Strengthening food security and livelihoods for coastal communities in the face of climate change
 Capacity building of coastal community groups in climate change adaptation strategies
- 3. Strengthening the collaboration of coastal communities and stakeholders in climate change adaptation actions

Project / I	Programme	Components	and Financing:
-------------	-----------	------------	----------------

No	Project Component	Expected Concrete Outputs	Expected Outcomes	Amount (US\$)
	Strengthening food security and livelihoods for	 1.1. There is a map of the catchment area that adapts to migration patterns and fish seasons 1.2. There is a new spot in the catchment area through 150 Fish Apartments at the project location 	Strengthened the adaptive capacity of fisherman in the face of changes in migration and fish seasons	117,572
1	coastal communities in the face of climate change	2.1. An increase in 3 units of Floating Net Cages managed by vulnerable groups 2.2. The Management of the Coastal Food House System by the Women's Group in several villages (pilots) which are the centers for food and product processing	Increased the diversity of livelihoods and income sources in vurnerable groups at the project site	187,941
2	Capacity building of coastal community groups in climate change adaptation strategies	3.1. 9 fishermen group increase their capacity in terms of institutional and sustainable coastal ecosystem management 3.2. 100 community people per village increased knowledge and awareness of responsiveness in terms of impacts and	Increased awareness and capacity of coastal communities in climate change adaptaion strategies	325,800

		adaptation strategies for climate change and disaster emergencies 3.3. The formation of coastal youth cadres		
3	Strengthening the collaboration of coastal communities and stakeholders in climate change adaptation actions	 4.1. Registration of 3 villages as Proklim village 4.2. Formulation of village action plans/policies in the effort of climate change adaptation strategy 4.3. 1 Coastal tourism villages improve their management 4.4. Building commitment to support from stakeholders in efforts to adapt to climate change at the project site 4.5. Managed project knowledge products as a form of dissemination of climate change adaptation 	Establishmented of multistakeholders elaboration action and policy support in response to the impact of climate change	179,821
4	Project Execution C	ost		83,758
5	Total Program Co	st		894,892
6	Project/Programme	cycle Management Fee charged by the Imp	plementing Entity (if applicable)	75,611
Amo	ount of Financing Red			970,503

Projected Calendar:

Milestones	Expected Dates
Start of Project/Programme Implementation	01 Juni 2023
Mid-term Review (if planned)	01 November 2024
Project/Programme Closing	31 Mei 2026
Terminal Evaluation	31 Agustus 2026

PART II: PROJECT / PROGRAMME JUSTIFICATION

A. Project / programme components

- 31. This project is designed to support climate change responsive development that can increase incomes, increase food security, and minimize losses from the impacts of climate change disasters experienced by households in coastal village communities. This will contribute to reducing poverty and stunting rates in the project location districts which are very high.
- 32. Without this project intervention, fishermen's sources of income are only fully dependent on fishing activities who face difficulties in obtaining catch due to changes in fish migration, changes in seasons and the risk of going to sea that endangers their lives. In addition, the impact of climate change disasters will further exacerbate material losses that must be borne by coastal communities. This condition makes coastal communities vulnerable to climate change in fulfilling family food and income accumulation which should be the capital of sustainability in developing their businesses. If this continues, there will be an accumulation of vulnerabilities that will exacerbate the impacts of climate change on coastal communities.
- 33. The most vulnerable groups in the fishing community must be involved as direct beneficiaries in productive activities, so as to build their livelihoods. The fulfillment of this will be encouraged through a multi-stakeholder collaborative action approach and the dissemination of learning which is expected to increase synergistic development support in responding to the impacts of climate change. Project Component 1: Strengthening food security and livelihoods for coastal communities in the

Project Component 1: Strengthening food security and livelihoods for coastal communities in the face of climate change

34. Strengthening food security and livelihoods will reduce the vulnerability of coastal communities, thereby strengthening community climate resilience. This strengthening will be achieved if the adaptive capacity of fishermen is strengthened in the face of changes in migration and fishing seasons (Outcome 1) and the increased diversity of sources of livelihood and income of the community in the project location (Outcome 2).

Outcome 1: Strengthened the adaptive capacity of fishermen in the face of changes in migration and fish seasons.

Output 1.1: There is a map of the catchment area that adapts to migration patterns and fish seasons 35. Map of the catchment area and the latest calendar that integrates local knowledge of fishermen with

- 35. Map of the catchment area and the latest calendar that integrates local knowledge of fishermen with technology that can be a reference for fishermen in the 9 project villages. In extreme weather conditions such as high-intensity storms, fishermen need more and more complex resources to remain productive. In such conditions, it does not only require the ability of fishermen and the fleet used, but also to consider the time factor and the location of the waters to be explored. This latest map and calendar will be very helpful for fishermen. As a result, fish circulation and migration patterns are mapped and the fishing season calendar is updated. So that it can reduce the operational costs of fishermen and increase the number of fish catches. The steps to achieve this are as follows:
 - 1.1.1. Study of migration patterns, distribution and seasonal calendar: This activity uses a Participatory Rural Appraisal (PRA) approach in identifying initial information in the form of a Focus Group Discussion (FGD) regarding the distribution and types of fish caught, analysis of constraints and potentials as well as a seasonal calendar. This information becomes a reference for possible changes in fish circulation and migration patterns. This process involves related parties, including fishermen, community leaders, youth leaders, government and academics as well as involving experts in the field of fisheries and marine affairs.
 - 1.1.2. On-site audit and mapping of fishing ground: after obtaining an initial description of the results of previous studies, visits to indications of new catch areas as well as fishing trials are carried out in order to produce an analysis of the potential of the area. There are at least 6 locations that are sampled by taking into account the observation of the fishing season. This activity is able to minimize the difficulty of fishermen in determining the location of the catch due to the impacts of climate change. The process of preparing the map will involve fishermen, community leaders who have been relying on local knowledge in sea activities and then combined with the involvement of experts. The methodology used is a survey and Participatory Rural Action (PRA) which contains a calendar of catch seasons, so that it will produce a distribution of catchment areas (including fish types) which is analyzed along with the season calendar. The use of this map will be evaluated periodically by

fishermen groups, such as the number of catches in the spot and the time of the catch, so that fishermen are able to update the catch location information according to the conditions that occurred at that time and the form of anticipation of the location of the catch which in a certain period is not good. In addition, the MAP results of THE PRA can be combined with the Climatology Agency (BMKG) info application which contains weather, climate, and earthquake information. So this process is also a form of sharing local and scientific knowledge from experts and program teams.

- 1.1.3. Workshop for the new Fishing Ground and Season Calendar: data generated from previous activities, then conducted a Workshop that clarifies the results with relevant parties, consisting of groups of fishermen, community leaders, youth leaders, academics, government and expert teams. The result is a calendar of fishing seasons and maps of fishing areas that become a reference for fishermen.
- Output 1.2: Fisherman are able to identify and develop new fishing spots through fish apartments 36. This output will strengthen the capacity of fishermen to identify and develop new catchment areas through fish apartments. Knowledge transfer is carried out by involving experts and with an assistance process. This increase in fishing ground spots will be an additional alternative catchmen area for fishermen in the project village, especially in the event of extreme weather that does not allow for long sailing. This spot will later be included in the map of the catchmen area. This spot increase is carried out through the facilitation of fish apartments, so it is expected to increase the number of fishermen's catches.
- 37. At the project site, fishermen use traditional sponges as tools to be used as pelagic fishing sites. Rumpon is made of bamboo, floats above the surface of the waters, the bottom stretches a rope of 10 to 15 meters rope vertically, ropes are attached to coconut leaves and various tree branches that are still equipped with leaves, then ballast so that they float in the water column. Rumpons are installed in the Neritic marine zone until the Meso Pelagic uses anchors. These characteristics cause the rumpon to be damaged faster and vulnerable to damage in the event of bad weather that causes waves.
- 38. Fish apartments will restore fish resources. This spot naturally provides food for fish, making it a good place for spawning adult fish, as well as protection and rearing for small fish. This fish apartment is a form of application of underwater restocking technology combined with the selection of spot locations that have minimal risk of weather anomalies (10-15 meters depth). Monitoring will be carried out periodically with fishermen. This is expected to provide optimal benefits for the availability of catchment resources. In the old spot, it was in an area that was prone to weather anomalies and there was no effort to restore fish resources or underwater restocking. At the project location, the form of climate change felt by coastal communities (Fishermen) is a weather anomaly. Weather anomalies cause changes in wind direction which have an impact on increasing sea waves. As a result, the fishing season becomes difficult for fishermen to predict. As a note, fishermen in the project location are small scale and traditional fishermen, so they are very dependent on weather conditions. to overcome this, fish apartments can be a solution to create new fishing locations for fishermen. Fish apartments are installed at a depth of 12 to 13 meters at the bottom of the water so that they are not affected by waves, to overcome surface waves and cannot interfere with fishing activities, apartments are installed in semi-enclosed water areas, for example in bays, headland sides, or on relatively low waters. safe from the waves. Types of fish that can be caught after installing fish apartments are demersal fish that have important economic value such as snapper and grouper or other types of fish.
- 39. Output 1.2 seeks to increase the capacity of fishermen in the form of introducing alternative fishing aids that are more resistant to changes in weather and sea waves. Fish apartments are installed below sea level at a depth of 10-15 meters from the fringing reef area. Fish house technology can become a new habitat for demersal fish that have high economic value and can become a new ecosystem through the coral recruitment process. In the process of installing a fish apartment requires various stages, such as:
 - 1.2.1. Survey of fish apartment placement location: This survey was conducted in a participatory
 manner between fishermen with community leaders, and experts. This survey is aimed to
 determining a worthy location for the placement of fish apartments. Eligibility criteria include, the
 waters are in semi-closed waters (bays), do not disturb coral reef ecosystems, are easily accessible
 to fishermen, the water surface is not choppy when the wind is strong. The survey begins with
 analyzing the area through mapping technology, then determining survey points, conducting surveys
 (dives to take underwater biophysical data, physical and chemical measurements of waters),

preparing reports and recommendations for the location of fish apartment installation. The survey stage starts from survey planning, implementation and discussion.

- 1.2.2. Assembling and installing a fish apartment: this stage is carried out after the agreement on
 the location of the installation of a fish apartment. This stage is carried out in a participatory manner
 through workshops, experts will explain the characteristics of fish apartments, how to assemble, and
 how to install. Then simulation and practice. Fish apartments will be assembled and installed by
 fishermen after this activity is carried out.
- 1.2.3. Fish Apartment Management: this stage is the stage where, fishermen manage and regulate fishing in the apartment area. The apartment will be monitored regularly, until it is declared that fishing can be carried out. All of these stages involve fishermen as key actors in output 1.2. This is done so that fishermen understand all processes so that they are able to plan stages independently when this project is completed.

Outcome 2: Increased the diversity of livelihoods and income sources in vulnerable groups at the project site.

Output 2.1: There is an increase in the encreachment of floating nets managed by vulnerable groups Increasing the capacity of knowledge and skills of vulnerable groups in managing coastal livelihood sources

40. Vulnerable groups are those who have the highest sensitivity e most vulnerable to the catastrophic impacts of climate change <u>disasters</u> at the project site, <u>especially</u>. <u>Their their</u> economic and social capacity is minimal. The intended vulnerable groupe <u>referred to is not only are</u> poor households, <u>(but including includes stunting households</u>), female heads of households, disabilities, people who do not have the ability or capital to go to sea anymore. <u>These vulnerable households will be assessed using the principle of triangulation confirmation</u>, to ensure that the beneficiary categories of vulnerable households are right on target. This output will address the vulnerability of the community's economic aspects in facing climate change, through a variety of sources of income as a livelihood strategy. If various sources of income are available, then the economic resilience of the vulnerable groups will be stronger. Vulnerable households that have been assessed at an early stage are then organized through the formation of Coastal Micro Groups. Coastal Micro Group can improve their capabilities in strengthening the management of livelihoods, one of which is through facilitating the development of floating net cage (KJA).

40.41. Organizing vulnerable groups will be carried out to strengthen their capacity to find alternative sources of income as a response to the impacts of climate change. One of them is the skill of eultivating fishery through floating net cages, from identification to management. Floating Net Cage is a fish farming and enlargement facility. Its installation on the surface of the seawater in waters that are semi-closed, or not affected by waves and currents triggered by weather anomalies. In cultivation and enlargement, it requires several skilled personnel to prepare fish feed, check water quality, and maintain floating Net Cage with the principles of good aquaculture practices (GAP) management. This is what we mean will by beingbe able to provide a variety of alternative livelihoodsform adaptive capacity for the economic resilience of vulnerable groups.

The stages of achieving these results include:

- 2.1.1. Participtory Poverty Assessment and Monitoring (PPAM): The initial stage starts from the
 assessment process of vulnerable groups using the PPAM method, in order to obtain targeted
 management candidates from vulnerable community groups. The vulnerable groups in question
 are the poor and fishermen who cannot afford to go out to sea far. This process will involve the
 community, village governments and companions. The expected result is the existence of a list
 of households that are classified as vulnerable categories, both from economic, socio-cultural and
 other exclusivity aspects according to mutual agreement.
- 2.1.2. Organizing Vulnerable GroupsHouseholds through Coastal Micro Group: After conducting the process of identifying vulnerable groups, organizing was then carried out through the formation of Coastal Micro Groups. Periodically facilitating the strengthening of Coastal Micro Groups which mobilize individuals and groups to have adaptive capacity in seeking alternative sources of income, one of which is the management of floating net cages. The floating net cage management model is carried out with the principle of shared ownership and benefits. So besides

Formatted: Indent: Left: 1.62 cm

Formatted: Indent: Left: 2.37 cm

having human capital, it is also supported through social, institutional and financial capital. KJA management will be connected with Coastal Food Houses and Fishermen's Groups, so that mutually supportive circulation occurs between groups in the village.

- organizing is then carried out to strengthen vulnerable groups, both in terms of capacity and institutions. The organization of vulnerable groups will be directed at strengthening institutionally and individual capacities in the management of the Floating Net Encroachment. The management model of floating net encroachment is carried out institutionally with the principle of shared ownership and benefits. So that, apart from having human capital, they are also supported through social, institutional and financial capital. The vulnerable groups in question are the poor and fishermen who are unable to carry out distant sea activities. This organization will strengthen the management of Korambah and contribute to their income institutionally and individually through farmed fish and enlargement.
- 2.1.3. Floating Net <u>Encroachment_Cage</u> Management Training: as an effort to prepare optimal management of floating net encroachment, capacity building is carried out for prospective managers related to aspects of floating net encroachment cultivation.
- **2.1.4.** Survey of Floating Net Cage location: This activity is carried out to ensure the location of the floating net cage. This activity is carried out by involving fisherman and accompanying with facilitator.
- 2.1.5. Facilitating of Floating Net Cage and fish farming facilities: The installation process is carried out by the Manager and facilitator.

Output 2.2: Managed Coastal Food House System by Women's Groups which become food centers and processing of production products. Increased capacity in accessing quality food and added value to fishery products through Coastal Food Houses

- 42. This output will encourage an increase in knowledge and ability of coastal households in obtaining guality food and added value to fishery products through Coastal Food Houses. Adequate food availability and consumption will reduce household vulnerability to the impacts of climate change. In addition, the processing of fishery products that have added value becomes group income, thus increasing economic resilience in facing the impacts of climate change.
- 43. Group strengthening will be carried out to drive Coastal Food Houses through reorganization of existing groups by establishing a Coastal Food Cooperative. The project will facilitate strengthening institutional management capacity, structuring cooperative administration and facilitating infrastructure that supports the operation of Coastal Food Houses and strengthening socialentrepreneurship
- 41.44. The manager of the Coastal Food Cooperative is part of a women's group that already exists in the village. Identification of prospective managers will be carried out, by looking at their concerns in the development of fishery and food products so far. However, it is possible that vulnerable households that have been previously assessed will become part of the management of the food cooperative. For example, in one of the project location villages, namely Tonyaman Village, there is a Processing and Marketing Group (Poklahsar) "Bahari Indah" (26 members), in Galeso Village there is the "Jala Mekar" Group (10 members). Currently, the group's activities are still limited in producing and marketing products, due to inadequate individual and institutional capacities, facilities, supporting facilities to a weak marketing system Will become a center for food and processing of production products. Currently, there are activities for processing catches by women's groups in project villages, but they are still very limited, ranging from capacity, supporting facilitios, to marketing systems.

Formatted

Formatted: English (United States)

Formatted: Indent: Left: 1.62 cm

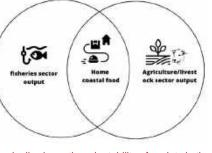


Figure 6 Processing Activities of Marine Indah Group's Catches, Tonyaman Village



Figure 7 Condition of Silele Flower Group Production House⁶

42.45. The Coastal Food Cooperative will be connected with the Coastal Micro Group (KJA manager) and the Fishermen Group, as an effort to ensure the supply of raw materials for food products. The principle of cooperation will be built on the principle of mutual benefit. In addition, the provision of other food sources will be obtained from cooperation in the agricultural or livestock sector. Every food ingredient managed by the Coastal Food House will be available and easily accessible to vulnerable groups and other coastal communities. Coastal food houses will form a supply chain system and food storage as well as



education on quality food consumption. So that it will gradually shape the adaptability of society in the context of food and financial security in dealing with the impacts of climate change. This project will support the development of women's groups at the project site through the Rumah Pangan system for food centers and processing of products. This group will be integrated with the fishermen's group and managers of the Floating Net Encroachment as a supplier of raw materials. The group business approach prioritizes Collective Business Management or Socioenterpreneurship. In addition, the activities of this group are sought to synergize with the food security program in the district where the project is located. The stages of achieving these results include:

- 2.2.1. Inventory and mapping of village food sources: This activity is a basic survey at the village level to analyze food conditions in the village, both in terms of availability or supply chain and in terms of food quality. The form of this activity is a participatory baseline survey, where community involvement in the inventory process is supported by a team of experts. The results of this activity will be a reference for the Coastal Food House to see opportunities for food improvement in the village. Of course, these efforts will be synergized to the village and district governments through recommendations on the results of inventory and mapping of village food sources, which hopefully can improve the availability and quality of food for rural communities.
- 2.2.2. Research on Consumption Patterns of Rural Communities: This activity is related to

Formatted: Indent: Left: 2.25 cm, No bullets or numbering

⁶ Sumber: Inas Zharifah Atiqah.2016

inventory activities and mapping of village food sources. This activity is to see the extent of the consumption patterns of rural communities, which affect the improvement of family nutrition, what are the constraints of fulfillment and fulfillment strategies. The results of this activity will also become recommendations for the government and related parties in terms of increasing consumption patterns as an effort to prevent stunting.

- 2.2.3. Women's group organizing: This activity is important to strengthen the institution of women's groups <u>which transformed into a Food House managing institution, in the form of a</u> <u>Cooperative</u>. This process will be accompanied by local assistance personnel, strengthening solidarity, knowledge and mechanisms of group work as well as the need for administrative legality of the institution. This series of activities also includes efforts to strengthen coordination and advocacy for the delivery of recommendations related to food security to the government and other relevant parties.
- 2.2.4. Collective Business Management Training: In addition to organizing, a series of capacity building in collective business governance was also carried out. One of the approaches used is Socioenterpreneurship. In addition, this training also contains the improvement of women's leadership capacity, advocacy and technical financial governance.
- 2.2.5. Product Diversification Training of catches for women's groups: This training is in order to
 increase the processing capacity of products for the group, resulting in diverse and high-selling
 value products. This activity ensures the involvement of all relevant groups, including fishermen
 as those who carry out capture fisheries activities, in order to ensure the supply of marine catch
 products that will be managed by women's groups into higher selling value food products. For
 example, managing marine catches into shredded, pupu' with or various other value-added
 products with more market value and durable packaging.
- 2.2.6. Product Market Access Expansion Training: The development of market networks is very
 important for business continuity. Efforts to expand market access need internal analysis and
 readiness. Therefore, as a result of this training, women's groups are independently able to
 analyze market expansion targets, both local and national by applying digital marketing
 developments.
- 2.2.7. Facilitation of Product Licensing and packaging: An important aspect of legality in assessing the quality of the products produced, be it PIRT, BPOM or Halal Labels. In addition, packaging is one of the determining factors for the value of the product apart from its quality.

Project Component 2: Capacity Building of Coastal community groups in climate change adaptation strategies

- 13.46. Climate change has an impact on the state of natural resources and socioeconomic conditions of fishing households at the project site. The impact on natural resources is in the form of changes in fish seasons and changes in wind patterns. In addition, there is also a series of disasters due to climate change such as tidal floods and abrasion⁷ including river sedimentation. The disaster process is affected by weather changes, sea surface temperatures, high waves and extreme weather intensity.
- 14.47. The socioeconomic impacts of fishing households are indirect impacts of climate change. This impact is preceded by changes in wind patterns and changes in fish seasons that affect fishing activity. As a result of these changes, fishermen have difficulty determining the location and catch season as well as the increased risk of going to sea. The social impact of tidal flooding, abrasion and river sedimentation is the disruption of clean water sources of the community.
- 45.48. Climate change also affects people's psychological well-being. Climate change is harmful to physical health, mental health and social relationships from exposure to extreme weather events. The effects of climate change can provide increased anxiety. Climate change affects human consciousness in responding to the surrounding conditions. The response will also have implications

Formatted: Indent: Left: 2.37 cm, Bulleted + Level: 1 + Aligned at: 3.89 cm + Indent at: 4.52 cm

⁷ https://www.mongabay.co.id/2022/02/12/ketika-banjir-pesisir-makin-parah-di-sulawesi-barat/

for relationships in interacting and their livelihood systems.

There are ecological vulnerabilities that can aggravate the impacts that must be felt by the 49. community at the project location. Based on data from the Climate Change Vulnerable Area of West Sulawesi, several project locations are included in the red zone, namely in Bambu and Tadui villages, Mamuju Sub District Mamuju District⁸, prone to floods and landslides. This condition applies in 9 villages where the project is located when viewed from the intensity of the disaster impacts of climate change that are getting worse. On the other hand, the project location includes earthquake and tsunami disaster prone areas.

Table 5 Data earthquake and tsunami West Sulawesi

No.	Year	Location	Type	Strenght	Effect
1	11- 4-1967	Tinambung, Polewali Mandar	earthquake - Tsunami	5,3 SR	58 people died, 100 injured, and 13 missing and landslides occurred
2	23- 2-1969	Majene	earthquake - Tsunami	6,9 SR	64 people died, 97 were injured, 1,287 houses and mosques were severely/lightly damaged.
3	6- 9 - 1972	Mamuju	earthquake	5,8 SR	Damage to buildings, vibrations felt until Majene
4	8 - 1 - 1984	Mamuju	earthquake	6,6 SR	2 people died, 5 seriously injured, 24 lightly injured and 70 buildings were heavily damaged and 278 lightly damaged.
5	8- 4 - 1993	Ulaweng, Mamuju	earthquake	5,3 SR	Landslides, and heavy and light damage to buildings.
6	14-1-2021	Majene	earthquake	5.9 SR	Damage and casualties
7	14-1-2021	Majene	earthquake	6.2 SR	Damage and casualties

Source: Processed from the Center for Volcanology and BMG Balai Region IV and several sources, 2022

Capacity building of coastal community groups is very necessary as a concrete effort in dealing 47.50 with the impacts of climate change and disaster emergencies.

Outcome 3: Increased Awareness and Capacity of Coastal Communities in Climate Change Adaptation Strategies.

Output 3.1: 9 group fishermen increase capacity in terms of institutional and sustainable coastal ecosystem management

4<u>8.51</u> Increasing the institutional and individual capacity of fishermen is very important. At the project site, there are several groups of fishermen, but the conditions are not active. Capacity building related to climate change, disasters and sustainable management of coastal ecosystems is very rare for them.



Figure 8 Group Secretariat

Through this project, institutional strengthening and individual capacity of fishermen will be 49.52 carried out to be able to realize and provide readiness in facing the impacts of climate change. In addition, it also encourages the improvement of fishermen's institutional networks both to the government and to other related parties. The stages to achieve this are as follows:

3.1.1. Organizing Fishermen's Groups: This activity seeks to strengthen fishermen to jointly identify problems, plan needs and mobilize resources including networks to strengthen fishermen's activities and institutions. This process will be accompanied by a field officer as a facilitator, so that

⁸ Balai Pengendalian Perubahan Iklim dan Kebakaran Hutan dan Lahan Wilayah Sulawesi Tahun 2018

the organization runs systematically. The expected results of fishermen groups can run independently to meet the needs and challenges of changes that will occur in the future, including climate change. Administratively, institutions also encourage increased legality and group work mechanisms. So they have the opportunity to get support related to institutional activities and go to sea in the context of facing the challenges of climate change.

- 3.1.2. Training 5 stages of mentoring for facilitators: Increasing the capacity of field officers as facilitators in project villages. Capacity building starts from the essence of the participatory approach, community facilitation and the role of facilitators, basic principles and community objectives, basic community facilitation skills in community facilitation and the framework for identifying problems and issues in community facilitation. It is hoped that facilitators will be able to be together with the community in understanding common conditions, problem studies, preparing plans, implementation and monitoring and evaluation and reflection.
- 3.1.3. Capacity Building Institutional Governance of Fisherman Group: Strengthening institutional governance is important for fishermen's institutional sustainability. Capacity building includes; Fishermen's Group Management, Leadership, The role of structures and members, Finance and internal regulation of the group.
- 3.1.4. Training of fishermen groups in the implementation of sustainable fishing practices: This
 capacity building is to build insights into sustainable fisheries practices for fishermen. This is
 important, so that the practice carried out prioritizes the principle of sustainability. This activity will
 involve Trainers from sustainable fishing practive practitioners and the District Marine and Fisheries
 Service.
- 3.1.5. Facilitating the development of a network of fishing groups to the stakeholders: Institutional
 strengthening is carried out not only internally, but seeks fishermen groups to be able to develop
 networks to support the sustainability of their activities. This activity will be carried out by fishermen
 groups accompanied by field officers, coordinating with stakeholders in the district periodically and
 according to thematic issues faced by the community.

Output 3.2: 100 beneficiaries in each village increase knowledge and awareness of the impacts and adaptation strategies of climate change and disaster emergencies

- 0-53. Increasing the capacity of village communities more broadly is carried out in each project village. The high risk of disasters and the level of vulnerability in the project village are the basis for increasing the capacity of the community in responding to disaster emergencies and building insights into climate change adaptation strategies. It is hoped that with the increase in capacity, communities will be much better prepared and anticipate the impacts of climate change. The stages of achieving this are as follows:
 - 3.2.1. Participatory climate change vulnerability and risk survey: This activity serves as a baseline for vulnerable areas and climate change risks for coastal village communities. The process of implementing activities is carried out by involving the active role of the community, the government and a team of experts so as to produce outputs that are understood by the parties. The results of this survey will be presented to the village government in preparing a Development Action Plan that is responsive to climate change. In addition, the results are also submitted to the district government, as input to activities or programs that are able to strengthen the climate resilience of the project village community.
 - 3.2.2. Climate change adaptation strategies training series: This training series is important to be given to communities after knowing the level of vulnerability and risk of climate change. This training series is designed how participants are able to design their own adaptation strategies based on local conditions of the village accompanied by trainers. Target beneficiaries in this Activity, the first is the Fishermen's Group in the Village Project, including women, people with disabilities and youth. This is to strengthen their capacity in recognizing the risks and vulnerabilities of climate change, be it at the family, community or village level. The second is the village government, where it is hoped that the introduction of climate change and adaptation strategies, can be internalized into the village development planning program.
 - 3.2.3. Training of Integrated Coastal Management (ICM): This training is to build insights into

coastal village communities whose areas of residence are adjacent to locations or spots that are vulnerable to disasters including the impacts of climate change and that have a history of being affected by disasters. In addition involves village governments, it is hoped that disaster management content can be internalized into villae policies or programs. The objectives of this ICM are The maintenance of basic ecological processes and the preservation of the environment and resources; Wisely improving the social and economic benefits of coastal resources; Achievement of sustainable development of coastal and marine areas. The implementation of ICM can be approached on a livelihood basis that is suspected to have interrelationships at the project site, such as: fisherment, fish farmers, farmers, breeders, and traders. This activity also involves the district government, including Bappeda, Marine and Fisheries Service, Environment Agency and other related sector agencies.

- 3.2.4. Disaster Management training series: Knowledge of disaster management is important for the community and village governments to project locations. This is expected to be able to reduce the risk of disasters that occur, including; Reducing physical, economic and psychological losses; Reducing the suffering of disaster victims; Speeding up restoration; and providing protection to refugees or communities. This activity will involve the active role of the District Disaster Management Agency (BPBD).
- 3.2.5. Training on domestic waste treatment, shipping, agriculture and aquaculture: The waste
 problem is a challenge in itself, including coastal areas. Without waste management and
 structuring, it will further aggravate ecological vulnerability. Therefore, it is important to increase
 the capacity of the community and village governments in waste treatment.
- Output 3.3: Formation of coastal youth cadres
- 54. In the current era, the increasing role of youth is a concern in any development process. In the district where the project is located, there have been various youth community movements, both in environmental and literacy issues. This project will strengthen the youth movement at the project site, through the approach of coastal village youth cadres as agents of change in facing the impacts of climate change. This output will begin with forming a Coastal Climate Resilience Group as a driving force for coastal climate resilience services. This group will play a role in managing climate change and disaster information including early warning systems. In addition, it also mobilizes coastal pollution prevention, especially from household waste.

Pollution of coastal ecosystems is one of the threats that exacerbate ecosystem vulnerability. 51 55 Based on field observations and publications, the project site is classified as a waste emergency. The existing waste does not only come from the area around the coast, but is a "garbage shipment" from other areas. This condition occurs when westerly winds occur or locally it is called "Rappang" (Detik.com "Majene Beach is surrounded by garbage, residents take advantage of looking for plastic and used wood; February 2022). Overcoming coastal pollution is important to address because it poses a death threat to coral and seagrass ecosystems, and can inhibit the growth of mangrove ecosystems. The Coastal Climate Resilience Group drives waste management by referring to circular economy principles. This project will strengthen the youth movement at the project site, through the approach of coastal village youth cadres. This is expected to be able to increase the role of youth in development. both in the form of services and village development-in order to increase resilience to the effects of climate change, from the aspects of access to food security, health, economy, education and disaster. In addition, youth cadres in the village are expected to be able to enlarge the process of decriming project achievements to a wider circle. Without the facilitation of these basic services, it will increase people's vulnerability in the face of the impacts of climate change. Politically (Demographic Bonus) and the proximity of technological developments, youth have the power to be able to influence policies.-The stages of achieving this are as follows:

 3.3.1. Organizing Coastal Youth Cadres: The formation of the Coastal Climate Resilience Youth Group is an initial stage. Youth cadres who are members are facilitated to increase capacity and awareness related to Coastal Climate Resilience in dealing with the impacts of climate change. Besides that, pushing the agenda of this group can be internalized in budget planning and village development, so that it can ensure the sustainability of achieving the vision of coastal climate resilience. Formatted: Indent: Left: 1.62 cm

Formatted

Formatted: Indent: Left: 2.37 cm

Formatted

- The formation of coastal youth cadres is an early stage. The cadres will be strengthened in the development process in coastal villages, including issues regarding basic services such as education and health.
- 3.3.2. Facilitating the Management of Coastal Pollution: in this activity, the capacity of youth cadres will be increased in relation to handling coastal pollution, especially from waste. Waste management refers to circular economy principles through the Garbage Bank. The cadres will socialize waste reduction, sorting and collection. Each waste will be collected based on its utilization, can be reused, repaired and reproduced to make it last longer. Furthermore, encourage recycling or rotation of types of waste that have been sorted, such as organic waste, which is processed into fertilizer products, while non-organic waste is turned into creative products in the form of bags, key chains, children's toys, baskets and others. This group will be encouraged to collaborate with Rappo.id, as one of the social enterprise institutions in Makassar City that processes waste into products that have market value.
- Facilitating the improvement of cadres in the provision of basic services and the improvement of the village economy: This activity will strengthen the network that supports the adaptive capacity of the village community, at least reducing the vulnerability of the community from basic aspects, such as education, health, food, and markets. This activity seeks a process of facilitate a coordination to the stakeholders who are able to support the adaptive capacity of village communities in dealing with the impacts of climate change. For example, the vulnerability of fishing households from the health aspect (including stunting), youth cadres will encourage a network of stakeholders to provinde health capacity of fisher network strengthens the health capacity of fisher network of project initiatives.
- 3.3.3. Facilitation of strengthening the Climate Change and Disaster Information Service Shelter: Strengthening this shelter becomes a service center for climate change and disaster information in the Village Project. In addition, this shelter is a center for youth creativity activities. Designed to be an information center that will be managed by youth groups connected to the village government. Disaster information including Early Warning System, climate change, Weather (including for fishing activities), Basic services, and creative activities will be produced at this shelter. Thus, coastal communities are always informed of new and relevant information about their activities.

Project Component 3: Strengthening The Collaboration of Coastal Communities and Stakeholders in climate change adaptation

52.56. Synergistic development is one of the keys to the success of development that is adaptive to climate change. Because, climate change, not only affects one sector or issue, but varies from environmental, social, food security, health and economy. So this project seeks support in the form of multi-stakeholder Collaborative Action.

The components of this project have outcomes, namely; the establishment of multi-52 57 stakeholder elaboration actions and policy support in response to climate change. Indonesia's commitment to take an active role in controlling the rate of rise in the earth's temperature must be transformed into a joint activity of stakeholders with a more strategic and smarter approach than usual. The Climate Village Program (ProKlim), which is designated as a national movement for communitybased climate change control, is one of the government's strategic steps in grounding the global issue of climate change into joint action at the local level. ProKlim contains climate change adaptation and mitigation actions by community groups in an effort to increase climate resilience and reduce GHG emissions or contribute to containing the rise in global average temperatures below 2°C as stated in the Paris Agreement in 2015. In one of the UNFCCC's 1/CP-21 decisions relating to non-Party Stakeholders (NPS), it is stated that communities, the private sector, financial institutions, and local governments are required to increase efforts and support actions to reduce emissions and build resilience and reduce vulnerability to the negative impacts of climate change. The continuous involvement of non-party stakeholders, including local governments, the private sector, the general public is a commitment of the Government of Indonesia as stated in the NDC document submitted to the UNFCCC Secretariat in 2016. As stated in the Regulation of the Minister of Environment and Forestry No. P.39 / Menlhk-Setjen / 2015 concerning the Strategic Plan of the Ministry of Environment Formatted: Indent: Left: 2.37 cm

and Forestry for 2015-2019, the programs and activities of the Directorate General of Climate Change Control (DGT) in this period are broadly directed at: 1) Increased effectiveness of climate change adaptation and mitigation; 2) Decreased area of forest and land fires; and 3) Increasing areas that have climate change adaptation capacity. Facilitation of villages/kelurahan that implement the Climate Village Program (ProKlim) is set as one of the indicators of the achievement of the target of increasing areas that have adaptation capacity with a target of 2,000 villages/kelurahan, which at the same time can also contribute to the achievement of the target of increasing the effectiveness of adaptation and mitigation of climate change at the site level. The activities of this program (outcome) target the registration of 3 villages as proclim villages, the establishment of 1 coastal tourism village managed by the Coastal Youth Cadre-Proklim, the establishment of a commitment to support the parties in climate change adaptation.

Outcome 4: Establishmented of Multi-Stakeholder elaboration Action and policy support in response to the impacts of climate change.

Output 4.1: Registration of 3 villages as Proklim villages

4-58. The Climate Village Program (Proklim) is a national scope program managed by the Ministry of Environment and Forestry in order to increase the involvement of the community and other stakeholders to strengthen adaptation capacity to the impacts of climate change and reduce GHG emissions and provide recognition of the adaptation and mitigation efforts of climate change that have been carried out that can improve welfare at the local level in accordance with regional conditions. Registration of the village as a Climate Village (PROKLIM) will legitimize the Project Village in an effort to deal with the impacts of climate change. PROKLIM Village has a plan (Proklim Action Plan) as a form of strengthening adaptation and mitigating the impact of climate change that is occurring. This is internalized into village or village planning. PROKLIM will facilitate the support of stakeholders in the realization of climate change adaptation and mitigation efforts in project villages. The implementation of Proklim refers to the Regulation of the Minister of Environment and Forestry Number 84 of 2016 concerning the Climate Village Program, in which there are main components, requirements for proposal, assessment and categories of PROKLIM.

- 55.59. Proklim's registration process will start from assessing the risk and level of vulnerability of the village or village to the impacts of climate change. Furthermore, a Proklim Village Action Plan was prepared, which contains mitigation and adaptation efforts that can be carried out at the village or village level. The Action Plan is the basis for strengthening support from stakeholders in increasing resilience and reducing the risk of climate change impacts. This will certainly strengthen the achievement of project objectives. In addition, this project also contributes to the achievements of the Government of the Ministry of Environment and Forestry, which targets 20,000 Proklim Villages.
- <u>56-60.</u> In the village project, there have been initiatives to adapt and mitigate climate change, but they are still limited. Through this project, it will increase existing initiatives in the form of Proklim Village Registration which has a Proklim action plan. The stages to achieve this are as follows:
 - 4.1.1. Facilitation of completeness of documents towards Climate Village (Proklim): This activity is carried out as the initial process of forming a Proklim village. The form of this activity is to facilitate the formation of working groups by involving village-level stakeholders, preparation of GHG vulnerability and emission profiles, development planning, capacity building and community institutions. The result of this activity is the existence of institutions authorized by the local regional leadership and agreeing on the scope of the task of the proclim group.
 - 4.1.2. Facilitation of Proclim registration support in 3 Project villages: this activity is carried out by coordinating the institutions and work plans of proclim villages to the village and district governments to get support in the registration process

Output 4.2: The preparation of village action plans/policies in an effort to adapt to climate change

57.61. Action plans at the village level are important in ensuring the sustainability of climate village management. In addition, village support and budgeting policies are important in improving the efforts made. This will be aligned with empowerment and food security programs in villages, both through village enterprise (BUMDES), Family Welfare Development group (PKK) and other mutually agreed entities. The stages to achieve this are as follows:

- 4.2.1. Facilitating participatory village policymaking: this activity is carried out by encouraging the
 active participation of the community and all parties to increase resilience to the impacts of climate
 change at the village level. The form of this activity is to conduct FGD aspirations and public
 consultations at the hamlet and village levels related to the proclim village policy facilitated by BPD
 in collaboration with the proclim group. The result of this activity is the existence of a draft zero
 village policy that will support community collective action in the implementation of village proklim.
- 4.2.2. Facilitation of the Climate Village (Proklim) action plan in a participatory manner: this activity is carried out referring to the data and information that has been collected at the preparation stage, including the results of vulnerability identification, climate risks and village policies on proclim. The form of this activity is an FGD re-presentation of the results of the study to remind residents / communities of the types and levels of existing threats, vulnerabilities and capacities owned so that the community can discuss and formulate goals and objectives to be achieved in dealing with the threat of climate change. The result of this activity is to develop a work plan that can support the achievement of targeted results.

Output 4.3: 1 Managed coastal environmental services through coastal tourism villages

68.62. Galeso Village has a tourist attraction, namely Mampie Beach. However, nowadays, tourist attractions are experiencing a threat to the impacts of climate change. This project encourages the improvement of village tourism management that is responsive to the impacts of climate change. Encouraging coastal ecotourism that utilizes sustainable management of environmental services. In the target village of ecotourism, there are Environmental Services in the form of Mangrove Areas and Coral Reefs. The Responsible Tourism ecotourism approach will encourage efforts to increase the capacity of existing Environmental Services, thereby strengthening coastal areas from the impacts of climate change, such as coastal floods and abrasion. Every tourist will be educated regarding the importance of coastal ecosystem resilience in the face of the impacts of climate change. The tourists will be guided to contribute to the resilience of coastal ecosystems, such as mangrove planting by tourists, reduction of coastal waste and others. Ecotourism is a forum for publications that build awareness of the importance of environmental sustainability. The stages to achieve this are as follows:

- 4.3.1. Comparative Study of Proklim Village Management has the potential for ecotourism: this activity is important to exchange information and knowledge about the tourism-based proclim management scheme that will be developed by the proclim group in the pilot village of Projoec. The form of this activity is FGD with tour management groups and visiting tourist sites that have been developed. The result of this activity is the increasing knowledge of proclim groups about tourism development that can contribute to the improvement of the ecosystem and the increase in the economic income of communities and villages.
- 4.3.2. Modeling Study on the improvement of coastal village tourism: this activity will be carried out
 to assess the feasibility of tourism which will be encouraged on the ProKlim tourism scheme by the
 group. The study will be carried out by assessing the results of mapping and village policies by
 experts in tourism planning by involving proclim groups, village governments and related agencies.
 The result of this activity is that there is 1 village that agrees to become a Proklim village that is
 integrated in village planning, zoning plans for coastal areas and small island islands of West
 Sulawesi province and local government programs through related agencies.
- 4.3.3. Coastal Village Tourism Governance Workshop: this activity will be carried out to disseminate the results of the assessment of tourism villages to stakeholders at the district, provincial and private sector levels. The form of this activity is the delivery of opportunities for support for cooperation between parties in the development of Proklim-based tourism villages at the pilot project location. The large design (Master Plan) of Coastal Ecotourism resulting from the 4.3.2 activity will be elaborated with the stakeholders in this activity. Interested parties can contribute to the development of coastal ecotourism. Identify the support of the parties as follows: 1) The District Tourism Office has a tourism development program; 2) Community and Village Empowerment Office, prioritizing the use of village budgets for tourism development; 3) The Ministry of Environment and Forestry, specifically for Proklim affairs, has a program that supports Proklim villages, where coastal ecotourism is located in a village registered with Proklim, and with the management of environmental services (Mangroves) for coastal resilience to the impacts of climate

change; 4) Marine and Fisheries Service, as a service that takes care of coastal areas; 5) University, can make this coastal ecotourism area an area of research and community service.

4.3.4. Facilitation of support for the improvement of coastal village tourism: this activity is carried
out to support tourism productivity that has been managed and developed by the proclim group.
The form of this activity is to increase the economic value of tourism through tourism promotion
activities, strengthening institutions and the capacity of tourism managers.

Output 4.4: The establishment of a commitment to the support of stakeholders in climate change adaptation efforts

59.63. Synergistic development is one of the keys to the success of development that is adaptive to climate change. This project seeks the role and commitment of stakeholders in supporting adaptation efforts carried out in project villages and even becomes duplication to other villages.

- 4.4.1. Project Kick off Workshop: conducted to stakeholders to get policy support in project implementation. This activity is carried out to introduce the Adaptation Fund program to parties at the village, district, provincial and private sector levels who are interested in the target location of the program.
- 4.4.2. Multi-stakeholder Hearings and Coordination: this activity is carried out to communicate
 program objectives and activity collaboration opportunities to stakeholders in supporting climate
 change activities at the pilot project site. The result of this activity is that key actors at the village,
 district and provincial levels can work together in supporting the collective action of the climate
 change movement in west Sulawesi province.
- 4.4.3. Climate Change Action Collaboration Workshop: this activity is carried out to obtain support and intervention of government and private sector level multi-stakeholder programs in supporting climate change action. The result of this activity is the existence of a memorandum of understanding on cooperation agreements to support climate change adaptation actions in the pilot project village of West Sulawesi
- 4.4.4. "Voices from the Coast" Festival: this activity is carried out involving all parties including, youth groups, CSOs, universities, women's organizations, children's forums, village communities, district governments, village governments, provincial governments and the private sector in campaigning for climate change action in the west. This form of activity is in the form of climate change adaptation action events. As a result of the event activities, the parties are actively involved in the climate change adaptation movement in the west

Output 4.5: Managed project knowledge products as a form of dissemination of climate change adaptation

60.64. The management of knowledge products is important for disseminating project ideas, as well as strategies for adapting to the impacts of climate change. This activity will encourage the optimization of the role and utilization of information technology developments.

- 4.5.1. Documentary Video Making: this activity is carried out by the Knowledge management TEAM
 by documenting the course of the program and the impact of change. The results of this
 documentary video will be utilized by national and international stakeholders as a learning medium
 for collaborative climate change adaptation actions at the project site
- 4.5.2. Facilitation of knowledge products such as books, posters, leaflets: this activity is important to record the process of program implementation, photograph changes in changes and learn program implementation that can be used by stakeholders as an effort to expand climate change action in Indonesia
- 4.5.4. Facilitation of the "Voice from the Coast" campaign channel: this activity is carried out by the Knowlege Management TEAM by utilizing information media in campaigning for climate change adaptation actions by involving academics, practitioners, local campion, and project implementation teams. The result of this activity is to increase public participation and millennials care about climate change.
- 4.5.5. Environmental Literacy Class: Environmental literacy is very important for every millennial generation to build awareness of the environment and be involved in overcoming environmental problems. This activity was carried out using the road show method of the Climate Change Adaptation FGD at the university and high school levels in West Sulawesi inviting students and

youth to be involved in climate change adaptation actions. The result of this activity is the increasing critical awareness of students and youth in climate change adaptation actions that are documented through writings, campaign actions and social activities for climate care.

• **4.5.6.** Locally designed info campaign: The activity encourages the youth community and cadres of coastal village youth to design a media campaign accompanied by the Knowledge Management Team of this Project. This process takes place as a form of transfer of knowledge and skills.

B. Project / programme provides economic, social and environmental benefits

- 61-65. This project will provide economic, social and environmental benefits for coastal communities in targeted locations and will contribute to improving gender equality, women's empowerment, involvement of youth groups in meeting the needs of targeted adaptation for women and men. All activities to be implemented apply the principle of participatory, transparent and inclusive so that all parties receiving benefits can be actively involved in achieving project objectives.
- 62.66. Economic benefits: This project will provide economic benefits for fishing communities affected by climate change. Fishing communities whose incomes are affected by climate change can be strengthened through increasing the diversity of livelihood sources and incomes of vulnerable groups. Activities that can support through small-scale businesses for women's groups, especially the wives of fishermen who have low incomes. The contribution of the local government is very important to promote the prodak of fishermen, providing facilitation of completeness of production advice for women's groups.
- 63.67. Šocial Benefits: This project will increase the resilience of coastal communities in the face of climate change and campaign for climate change adaptation action through capacity building for all stakeholders such as local governments, village communities, women's groups, fishermen's groups, disability groups and youth groups.
- <u>Environmental Benefits</u>: This project will improve marine ecosystems, namely the growth of coral reefs properly. Coastal communities will be closer to fishing activities. In addition, interventions in the development of coastal ecotourism can have a positive impact on the environment because the community will maintain pollution to the sea, cleanliness of the beach and get economic value through the development of coastal tourism to contribute to direct beneficiaries.
- 66-69. Vulnerable groups and women beneficiaries are the focus of this project. The process of identifying and assessing vulnerable groups and women is carried out through the in-depth Participatory Poverty Assessment and Monitoring (PPAM) method. This becomes the basis for strengthening vulnerable groups and women so that they are right on target. On the other hand, strengthening women and vulnerable groups, is not only focused on outcome 2, but on every activity in other outcomes, by encouraging the involvement of at least 30% of women and vulnerable groups. For example, in village community capacity building training activities, it is targeted that at least 30% of women and vulnerable groups will participate. Another example, at village level meetings, will ensure the involvement of women and vulnerable groups 30%. Participation of women and vulnerable groups during project implementation

Table 6 Project Beneficiaries

Output	Direct Beneficiaries	Indirect Beneficiaries	Economic	Social	Environment
Output 1.1. There is a map of the catchment area that adapts to migration patterns and fish seasons	450 fishermen in 9 villages	2,095 fisherman in 3 sub district	Closer sources of people's livelihoods and reduced costs of going to sea	Participation rates and knowledge-based processes in the face of climate change	Helping to maintain marine ecosystems based on planning
Output 1.2. Fisherman are able to identify and develop new fishing spots through fish apartments	450 fishermen in 9 villages	2,095 fisherman in 3 sub district	Closer sources of people's livelihoods and reduced costs of going to sea	Fishermen can jointly catch fish in new areas	Safeguarding coral reefs
Output 2.1. There is an increase in the encrease the floating- Nets managed by vulnerable groups Increasing the capacity of knowledge and skills of vulnerable groups in manading coastal livelihood sources	75 people	2,095 fisherman in 3 sub district, 33,554 peoples in 3 sub district, Fishing business actors	Income for vulnerable groups	Managed as a group, the beneficiaries are vulnerable groups, women	Application of the Principles of Good Aquaculture Practices

Output 2.2. Managed Coastal Food House System by Women's Groups which become food- centers and processing of- production- production- products[ncreased capacity in accessing quality food and added value to fishery products through Coastal Food Houses	75 people	2,095 fisherman in 3 sub district, 33,554 peoples in 3 sub district, Government (contribute to improving food security)	Increasing the value of fishery products (end products) and food sources	Managed in groups and improves community interaction (social)	Waste Treatment Management
Output 3.1.9 group fishermen increase capacity in terms of institutional and sustainable coastal ecosystem management	450 people	2,095 fisherman in 3 sub district, 3,554 peoples in 3 sub district, Government	There is a capacity for access and community support in managing natural resources	The existence of social readiness of the community to face climate change	The development of integrated and sustainable coastal ecosystems
Output 3.2. 100 beneficiaries in each village increase knowledge and awareness of the impacts and adaptation strategies of climate change and disaster emergencies	900 people (man and women)	33,554 peoples in 3 sub district, Government	Reduced potential household economic losses due to climate change disasters	Building capacity and collective consciousness in the face of the impacts of climate change (Socio- Psychological)	Protection and strengthening of coastal ecosystems against the impacts of climate change through collective awareness
Output 3.3. Formation of coastal youth cadres	3 groups (90 youth people, man and women)	33,554 peoples in 3 sub district, Government	Access to technology makes it easier to market fishery products	Youth generations are involved in campaigning for climate change adaptation	Youth involved in protecting the environment and environmentally conscious campaigns
Output 4.1. Registration of 3 villages as Proklim villages	3 village government (45 people)	13,262 people in 3 village, Government	There is program support and budgeting at the national, provincial, district and village levels	Strengthening community institutions in implementing local actions on climate change adaptation and mitigation at the site level	Decreased degradation of the coastal environment at the site and increased ecosystem management
Output 4.2. The preparation of village action plans/policies in an effort to adapt to climate change	3 village government (45 people)	13,262 people in 3 village, Government	Cross-sectoral government budgeting support in dealing with the impacts of climate change	The creation of policy directions for climate change adaptation and mitigation actions through Proklim as a bottom-up approach in climate resilience programs at the local level	Decreased degradation of the coastal environment at the site of the site
Output 4.3. Managed coastal environmental services through coastal tourism villages	45 people as a tourist actors	3,222 people in village tourism, Government, Tourist visitors	The creation of new jobs and the increase in people's income through environmental products and services	Changes in people's attitudes and behaviors about coastal environmental awareness	Improving the management of coastal environmental services (mangroves and corals) that are responsive to climate change
Output 4.4. The establishment of a commitment to the support of stakeholders in climate change adaptation efforts	450 fishermen	170,221 people	Increasing program synergy across regional sectors so that they are able to adjust to the form of budgeting	There is community certainty in managing coastal resources at the site level	The preservation of coastal and marine ecological functions
Output 4.5. Managed project knowledge products as a form of dissemination of climate change adaptation	90 youth people as contributor	170,221 people	The emergence of the angst of the landed community in the face of climate change	The emergence of a knowledge product that is disseminated during the project run until the end of the project	The preservation of coastal and marine ecological functions

C. Analysis of the cost-effectiveness of the proposed project/programme.

66-70. This project is much more cost-effective than other projects such as insurance for fishermen because the main objective of this project is to build capacity, empower fishing communities, and strengthen their food and livelihood systems so that fishing households can adapt to climate change. This means that this project has a long-term positive effect compared to projects such as fishermen's insurance. Fishermen's insurance projects require fishermen to spend money to pay premiums. Even though the amount of the premium in nominal terms may not be large, for poor fishing households allocating income to pay the premium is quite burdensome. In addition, compared to introducing location-aware mobile devices for fishing collaboration to fishermen, this project is much more efficient, even for similar activities, this project also has similar outcomes to the introduction of mobile devices to identify fishing areas. The outcome is in the first project component, namely 1.1. There is a map of the catchment area that adapts to migration patterns and fish seasons and 1.2. Fisherman are able to

identify and develop new fishing spots through fish apartments. In fact, it doesn't only help fishermen to find other fishing areas, these outcomes actually make fishermen several new fishing areas.

57.71. In this project there are specific outcomes aimed at increasing the capacity of fishermen to diversify their sources of income, namely Outcome 2: Increased the diversity of livelihoods and income sources in vulnerable groups at the project site. To diversify the livelihood sources of fishermen households, the project will involve women's groups who will process the catch into derivative products that can be sold and have a higher added value. The approach used is Collective Business Management or Socioentrepreneurship. This approach is very relevant to the main objective of this project, which is to empower the community, especially the vulnerable groups in the project location. They manage the business in groups by utilizing social capital that is already strong among them. That is why the Socio-entrepreneurship approach is considered the best compared to other approaches, for example providing individual venture capital assistance.

68.72. In the table below, the ratio of budget to output and beneficiaries is illustrated. The ratio of budget and output is greatest, namely in outcome 4 of 35,964.20 per output. Cost efficiency will be more clearly seen if the average budget per output is divided by the total beneficiaries of each output. Table 7 Rasio Budget, output and beneficiaries

Output	Beneficiaries	Budget Per Output (US\$)	Budget rasio per beneficiaries (US\$)
Output 1.1. There is a map of the catchment area that adapts to migration patterns and fish seasons	450 fishermen in 9 villages	58,786	130.64
Output 1.2. Fisherman are able to identify and develop new fishing spots through fish apartments	450 fishermen in 9 villages	58,786	130.35
Output 2.1. Increasing the capacity of knowledge and skills of vulnerable groups in managing coastal livelihood sources There is an increase in the encroachment of Floating Nets managed by vulnerable groups	75 managers	93,970.50	1,252.94
Output 2.2. Increased capacity in accessing quality food and added value to fishery products through Coastal Food Houses Managed Coastal Food House System by Women's Groups which become food centers and processing of- production products	75 managers	93,970.50	1,252.94
Output 3.1. 9 group fishermen increase capacity in terms of institutional and sustainable coastal ecosystem management	450 people	108,600	241.33
Output 3.2. 100 communities in each village increase knowledge and awareness of the impacts and adaptation strategies of climate change and disaster emergencies	900 people	108,600	120.67
Output 3.3. Formation of coastal youth cadres	900 people	108,600	120.67
Output 4.1. Registration of 3 villages as Proklim villages	13,262 people	35,964.20	2.71
Output 4.2. The preparation of village action plans/policies in an effort to adapt to climate change	13,262 people	35,964.20	2.71
Output 4.3. Managed coastal environmental services through coastal tourism villages	3,222 people	35,964.20	11.16
Output 4.4. The establishment of a commitment to the support of stakeholders in climate change adaptation efforts	170,221 people	35,964.20	0.21
Output 4.5. Managed project knowledge products as a form of dissemination of climate change adaptation	170,221 people	35,964.20	0.21

69.73. BNPB released data on the calculation of estimated losses arising from disasters due to climate change. Released on the inarisk.bnpb.go.id page, Mamuju, Polewali Mandar and Majene Regencies each suffered losses due to natural disasters. In Majene Regency, National Board for Disaster Management (BNPB) calculated that there was a loss of Rp. 6,142,697,000 as a result of the disaster, in Mamuju Regency Rp. 13,294,307,000, and in Polewali Mandar Regency Rp. 17,032,804,000. This loss is the total of physical losses (damaged houses, damaged public facilities, etc.) and economic losses (loss of economic value). Total losses in these three districts reached Rp. 36,469,808,000. The value of economic losses includes the loss of economic value for each potential business sector in the three regions, including the fisheries sector. This figure is a calculation for 2004-2015 or an accumulation of 11 years which is the result of a disaster risk assessment compiled by BNPB.

70.74. If there are no efforts or interventions to deal with or adapt to climate change, then the potential for losses due to disasters in the three regions will be even greater in the future. Bappenas has already

made projections of economic losses due to disasters up to 2045. According to Bappenas' projections, nationally, Indonesia will experience economic losses in 2045 of Rp. 562,831,000,000,000. This figure has increased by 30.42% compared to the 2015 calculation. Bappenas' assumption in projecting an increase in losses due to disasters is due to projected population growth which automatically increases infrastructure development and production land, in addition to the concentration of population in urban areas with high levels of development. infrastructure increases and the assumption that the carrying capacity of the environment as a source of life also weakens.

74.75. Bappenas projections can be used to project economic losses in the three program target districts. Bappenas projects that there will be an increase in economic losses of 30.42% from 2015 to 2045 nationally. If the growth rate is used in the three districts where the program is located, it is projected that if there are no current efforts to deal with or intervene in climate change, then the total economic loss in these three districts in 2045 or the next 23 years will be Rp. 47,563,923,594 or an increase of Rp. 11,094,115,594.

72.76. This project aims to build community resilience to the impacts of climate change. The budget needed in this program is Rp. 15,079,675,614 or equivalent to US\$ 970,503 (assuming an exchange rate of Rp. 15,538), or specifically for the program budget (total program cost) of Rp. 13,904,847,434 or the equivalent of US\$ 894,893. With this budget, it is hoped that the three objectives of this program can be achieved, namely first, Strengthening food security and livelihoods for coastal communities in the face of climate change, second, Capacity building of coastal community groups in climate change adaptation strategies, and third, Strengthening the collaboration of coastal communities and stakeholders in climate change adaptation actions. If this goal is achieved, economic losses due to climate change can be minimized.

- 73.77. Using the projected figures for economic losses in 2045, the investment is Rp. 13,904,847,434 or the equivalent of US\$ 894,893 (assuming an exchange rate of Rp. 15,538) is expected to reduce the total economic loss previously estimated in the three districts, namely Rp. 47,563,923,594 or the equivalent of US\$ 3,061,136 (assuming an exchange rate of Rp. 15,358) in 2045 or the next 23 years. Losses that can be minimized apart from physical and economic losses, are also losses that must be borne by fishermen due to loss of catchment areas due to disasters.
- 78. The duration of the program only lasts for three years, so it is important to ensure the sustainability of the program. One of the important variables that must be available to ensure the program continues is budget sustainability. Although the program has been completed in three years, this program will not stop because there are budget allocations from provincial, district, and village governments. That's why this program involves many stakeholders, because we envision the support of stakeholders not only at the time of the program, but also when the duration of this program ends. One way is the budget allocation from the provincial, district, and village governments to continue or maintain what this program has provided.
- 79. In addition, analysis cost effectiveness is also done by comparing project interventions with other projects. The following details are the projects implemented based on the planning of each alternative project:

Floating Net	Cade		•	
Indicator	Capture Fisheries Business Assistance (Ships, Machinery, and Fishing Equipment)	Floating Net Cage	•	Formatted
Total Cost	<u>\$ 340,394.90</u>	<u>\$83.436,24</u>		Formatted
Productivity	Depends on the fish population	Depends on the quality of sea water which is generally long term		Formatted
Durability	Relatively short with the age and intensity of	Relatively long depending on the condition		Formatted
	use of ships and fishing gear	and quality of sea water		
Vulnerability	Uncertain catch	It's not easy to spread disease		Formatted
Maintenance	Requires maintenance of boats and fishing	Requires net maintenance		Formatted
	gear			Formatted
Labor	Requires healthy and generally non-disabled	Can be done by workers who are no longer		Formatted
-	workers	able to go to sea (parents) and disabilities		Formatted
<u>Carbon</u>	Generates relatively high emissions from	Produces relatively low emissions		
Efficiency	fishing boat activities			Formatted
				Formattod

Formatted: Font: Bold				
Formatted: Indent: Left: 2.25 cm, No bullets or numbering				
Formatted: Font: 10 pt				
Formatted Table				
Formatted: Font: 10 pt				
Formatted: Font: 10 pt				
Formatted: Font: 10 pt				
Formatted: Font: 10 pt				
Formatted: Font: 10 pt				
Formatted: Font: 10 pt				
Formatted: Font: 10 pt				

Sustainability	Economic, Social	Economic, Social, environmental		Formatted: Font: 10 pt
<u>Ecosystem</u> impact	 Has a relatively high potential to damage marine ecosystems from fishing activities, especially in nets and trawls; Potential for overfishing 	Does not require land; Cultivation activities that adapt to seawater conditions; Management of Good Aquaculture practices will minimize pollution.		Formatted: Font: 10 pt

- 80. Based on the effectiveness of spending, the capture fisheries business assistance program in West Sulawesi has spent more than \$ 340,394.90, if divided across 5 districts, then each district will receive \$ 68,078.98, with details of assistance in the form of machines, boats measuring 3-15 GT and fishing gear. Meanwhile, the floating net cages cost \$83,436.24, divided by the 3 project location districts, so each district gets an allocation of \$27,812.08,
- 81. From the point of view of beneficiary accuracy, the capture fisheries business assistance strategy targets coastal community groups who generally still have the capital and ability to go to sea and fish, but are still classified as vulnerable to climate change with changes in fish migration patterns and seasonal patterns. While the floating net cage assistance strategy targets community groups that are not covered from the previous strategy which are at the lower levels and do not have the capital and capabilities, this community group is identified with poor households, female heads of households, disabilities, and people who no longer have the ability to go to sea. Departing from this, floating net cages are expected to be able to provide economic benefits through diversification of livelihoods for the most vulnerable groups, so that they are able to withstand the impacts of climate change.

Coastal Food House

oouolar r ood mol			~	Formatted. F
Indicator	Non-Cash Food Aid (BPNT)	Coastal Food House		Formatted: Li
Total Cost	USD 83.255,97 per year	USD 73.939,23 per 3 years		Formatted: Fo
Productivity	The amount and type of food has been	The amount of food always experiences a		Formatted Ta
	determined by the government	positive and diverse trend due to the		Formatted Ta
		production process	////	Formatted: Fo
Durability	Follow the time period set by the	The period of time is relatively long along	\/\	Formatted: Fo
	government	with the establishment of connectivity	/ //	Formatted: Fo
		between KJA and fishermen groups	$\langle \rangle$	Formatted: Fo
Vulnerability	 At any time, it can stop or change 	Will continue to grow along with the	\ V	Formatted: Fo
	in accordance with government	increasing capacity of members		
	policy	Creating independence due to the		Formatted: Fo
	 Creating dependence on aid 	initiative of group members		Formatted: Fo
maintenance	No maintenance	Requires care of food house facilities		<u>}</u>
Workers	Workers only come from the government	Can involve the workforce of the Elderly,		Formatted: Fo
	apparatus	Disability, and other vulnerable groups		Formatted: Fo
Carbon Efficiency	Emissions from the food aid distribution	Emissions are relatively low because the		<u> </u>
	process due to using conventional	production process uses appropriate		Formatted: Fo
	means of transportation	technology		
Sustainability	Health	Economic, Social, and Health		Formatted: Fo
Ecosystem	The potential for pollution from the aid	Potential pollution from aid production and	•	Formatted: Fo
Impact	distribution process is relatively at risk of	distribution processes is relatively low risk of	\sim	Formatted: Fo
	damaging the ecosystem	damaging ecosystems,		Formatted: Fo
Food assistance w	ith a value of USD.13.17/month for each	household. If multiplied by the beneficiaries		Formatted: In

7 of 525 people, the value is USD 83,255.97 / year. Whereas if the intervention is through a coastal food house with the same number of beneficiaries the value is USD 73,939.23. Expenditure made through the coastal food house only once during the duration of the project and will continue to impact or continue after the project ends. While BNPT expenses are carried out every year. When compared over the duration of the Project, this means that the value that will be issued through the BNPT is USD 249,767.91. Thus, coastal food home interventions are far more effective and efficient when compared to Non-Cash Food Assistance or BNPT.

D. Project / programme with national or sub-national sustainable development strategies

Formatted: List Paragraph, Indent: Left: 1.62 cm, Numbered + Level: 1 + Numbering Style: 1, 2, 3, ... + Start at: 1 + Alignment: Left + Aligned at: 7.94 cm + Indent at: 8.57 cm

Formatted: English (United States)

-	Formatted: Font: Bold
	Formatted: List Paragraph, Indent: Left: 2.25 cm
-	Formatted: Font: 10 pt
$\langle \rangle$	Formatted Table
$\left(\right)$	Formatted: Font: 10 pt
$\left(\right)$	Formatted: Font: 10 pt
$\left(\right)$	Formatted: Font: 10 pt
$\langle \rangle$	Formatted: Font: 10 pt
-	Formatted: Font: 10 pt
	Formatted: Font: 10 pt
	Formatted: Font: 10 pt

Formatted: Indent: Left: -0.09 cm, Hanging: 0.09 cm Formatted: Font: 10 pt, Not Highlight

Formatted: Font: 10 pt, Not Highlight

- 75-82. "Strengthening the Adaptive Capacity of Coastal Village Communities in Supporting Food Security in Response to Climate Change through Multi-Stakeholder Elaboration Action in West Sulawesi Province.", overall is closely related to policy initiatives- development responsive to climate change at the global, national to sectoral policies in each different agency. This project and its translation to the level of technical activity manifests a form of support for the Global Sustainable Development initiative, which aims to create a pattern of development with a socio-ecological, responsible and inclusive perspective. The sustainable development agenda was created to address the demands of world leadership in tackling poverty, inequality, and climate change in the form of concrete action.
- 76.83. Of the 17 SDGs, the three components arranged in the project are particularly relevant to the goals of the SDGs. First Component: Strengthening Food Security and Livelihoods of coastal communities in the face of climate change contains implementation actions that intersect with the 2nd goal of the SDGs, namely Zero Hunger, the 5th goal is Gender Equality, goal 12, Responsible Consumption and Production, goal 14, namely Life Below Water where the sustainable protection of the ocean and marine resources is a priority. The second component of the project: Capacity Building of Coastal Community Groups in the Climate Change Adaptation Strategy, targeting the 13th goal and the 16th goal, namely Climate Action, as well as the development of Peace, Justice and Resilient Institutions.
- 77-84. The third component: strengthening the collaboration of coastal communities and parties in climate change adaptation, is also part of the support for global initiatives targeting goals 13 and 16 of the SDGs, and is particularly relevant to the 17th goal of the SDGs, related to partnerships at various levels that can be reached.
- 78.85. Global climate change responsive initiatives have certainly been translated into the national policies of the Government of Indonesia at the national level to sectoral policies. As an integral part of Indonesia's contributive efforts to respond to the climate change agenda, Indonesia is committed to implementing the Nationally Determined Contribution (NDC) to the fullest by 2025, in accordance with the Paris 2015 agreement. In the forestry sector, for example, Indonesia set the Indonesia Folu Net Sink. In terms of fiscal aspects, it has launched Indonesia's CGF's Country Programme. The Programme Document is a key reference for program initiators to align each project or programme proposal with national priorities in order to facilitate their opportunities to access climate change program funding.
- 79.86. Based on formal legal aspects, the Government of Indonesia has established Presidential Regulation Number 61 of 2011 concerning The National Action Plan For Green House Gas Emissions Reduction (RAN-GRK). This regulation is the legal basis for the action plan. Which is technically stated in the RAN-GRK and RAD-GRK Implementation Guidelines documents, especially in supporting the marine and fisheries sector and Proklim.
- 80-87. Judging from its relevance, this Project will make a major contribution in two key Initiatives at the national level. *First*, the Climate Village Program (Proklim). A national program managed by the Ministry of Environment and Forestry in order to increase the involvement of communities and other stakeholders to strengthen adaptation capacity to the impacts of climate change and reduce Greenhouse Gas emissions and provide recognition of the adaptation and mitigation efforts of climate change that have been carried out that can improve welfare at the local level in accordance with regional conditions. The project's contribution to the proclim is explicitly reflected in the elaboration of the 3rd component, Output 4.1. dri proposal, which targets 3 out of 9 villages where the projet development is a pilot pilot of climate villages. More specifically, under the coordination of the Directorate of Environment, Indonesia also launched the LCDI-Low *Carbon Development Indonesia program*.
- 81.88. The second policy is the National Action Plan-Climate Change Adaptation (RAN-API). RAN-API as a comprehensive national climate adaptation program design has integrated elements that must be present in every development program, namely gender responsive guidelines prepared by the Ministry of Women's Empowerment and Child Protection. The objective of this project is to design step by step action that is contributive to the 4 fundamental frameworks of the RAN-API, including Technology, Infrastructure, Governance and Capacity Building. Among the four frameworks, the picture of project activities touches on all aspects, but there is a deeper emphasis on aspects of Governance

and Capacity Building. A description of the relationship between the project components and the objectives of the SDGs and their relevance in supporting pre-existing policies/initiatives, is illustrated in the following figure:



Figure 9 Relevance of Project Components to Central Government Policies

E. Project / programme meets relevant national technical standards

Project activities are guided by:

- 1. Law Of The Republic Of Indonesia Number 11 Of 2019 on National System of Science and Technology;
- Law Of The Republic Of Indonesia Number 7 Of 2016 on Empowering Fishermen, Fish Cultivators, and Salt Farmers;
- Law Of The Republic Of Indonesia Number 1 Of 2014 on Amendment To Law Number 27 OF 2007 ON Management of Coastal Zone and Islands;
- Law Of The Republic Of Indonesia Number 20 Of 2014 on Standardization and Conformity Assessment;
- 5. Law Of The Republic Of Indonesia Number 23 Of 2014 on Local government;
- 6. Law Of The Republic Of Indonesia Number 32 Of 2014 On Marine Affairs;
- Law Of The Republic Of Indonesia Number 45 Of 2009 On Amendment To Law Number 31 Of 2004 On Fisheries;
- Regulation Of the President Of The Republic Of Indonesia Number 83 of 2020 on Makassar Strait Interregional Zoning Plan;
- Regulation Of (The) Minister of Ministry of Environment and Forestry OF THE REPUBLIC OF INDONESIA number P.33/Menlhk/Setjen/Kum.1/3/of 2016 on Guidelines for preparing climate change adaptation actions
- 10. Regulation Of The Province Of West Sulawesi Number 6 Of 2017 on Zoning Plan for Coastal Areas and Small Islands of West Sulawesi Province 2017 2037.
- Decree of the Minister of Marine Affairs and Fisheries of the Republic of Indonesia Number 80/Kepmen-Kp/2016 concerning Fishery Management Plans for the State Fisheries Management Area of the Republic of Indonesia.
- 12. Regulation Of (The) Minister Of Ministry Of Marine And Fisheries Affairs Of The Republic Of Indonesia Number 18 Of 2021 on Placement of Fishing Equipment and Fishing Aids in the Fisheries Management Area of the Republic of Indonesia and the High Seas and Arrangement of Fishing Andon.
- 13. Regulation Of (The) Minister Of Ministry Of Marine And Fisheries Affairs Of The Republic Of Indonesia Number 27 Of 2021 on Fishing and/or Fish Cultivation in the Fisheries Management Area of the Republic of Indonesia for Non-Commercial Purposes.
- 14. Regulation Of (The) Minister Of Ministry Of Marine And Fisheries Affairs Of The Republic Of Indonesia Number 28 Of 2021 on Implementation of Marine Spatial Planning.
- 15. Regulation Of (The) Minister Of Ministry Of Marine And Fisheries Affairs Of The Republic Of Indonesia Number 59 Of 2021 on Increasing the Added Value of Fishery Products.
- 16. Decree of the Minister of Marine Affairs and Fisheries of the Republic of Indonesia Number 19 of 2022 concerning Estimation of Potential Fish Resources, Amount of Permissible Fish Catch, and Level of Utilization of Fish Resources in Fisheries Management Areas of the Republic of Indonesia.
- 82.89. In output 1.2, the fish apartment has met the standards according to the guideline point 4, the material used is Polypropylene so that it does not have the potential to produce hazardous chemicals

for fish. The fish apartment is a product of the Great Fishing Center, the institution is an institution under the Ministry of Maritime Affairs and Fisheries. The installation of fish apartments refers to guidelines for points 2, 3, 6, 7, 8 and 9, so that they will not interfere with fish immigration areas, do not damage the marine ecosystem, apartments can be used as spawning ground, nursery ground, feeding ground, and fishing ground areas. Installation will be adjusted to the designation of the area and will be intensely consulted with the local government, to ensure it does not violate applicable regulations. In addition, the management aspect refers to the regional authoritiesby guideline 5. Furthermore, in study activities, such as migration patterns, distribution and seasonal calendars, survey activities, workshops, and training guided by point 1 as well as various instruments of scientific research principles, and regulations of the Minister, or the director general under a ministry agency as a derivative of these guidelines. Fish apartments, on the aspect of materials and placement criteria have met the standards in accordance with 4. Law Number 20 of 2014 concerning Standardization and Conformity Assessment, so that these criteria have received SNI 8192:2015 and SNI 9016:2021. Meanwhile, the aspect of the suitability of the placement space and space allocation has been explained in the proposal by referring to laws, presidential regulations, Ministerial regulations and regional regulations.

F. If there is duplication of project / programme with other funding sources, if any.

83-90. Currently, there are no similar projects in the project location that will be developed in this proposal. However, the institutions that are members of the Consorsium "Garis Biru" as program implementing partners have made many efforts to empower communities, research, strengthen policies and improve the economy of coastal communities in the fisheries and fisheries sector, both in the province of West Sulawesi and in other locations. Several projects that have been carried out in other locations and will be duplicated in this part of the project, by taking lessons from good practices that are in accordance with the context of the current project location: Table 8 Lessons that can be adopted from other projects

		adopted from other projects				
No	Project	Focus	Location	Information	-	Formatted: Font: (Default) Arial, 9 pt
1	Project ISLME - GEF (Enabling transboundary cooperation for Sustainable management of the indonesian Seas)	To facilitate the implementation of fisheries management through an eccosystem and coastal approach in the ISLME area to ensure resource utilization through Trans-Boundary Diagnostic Analysis (TDA) and the development of a Strategic Action Program (SAP). The Implementation of this project targets certain types of fish, such as: Snaper, Grouper, Mangrove Crab, Crab and Lobster	WPP 713 (Central Java and East Kalimantan), WPP 573 (West Nusa Tenggara) and WPP 714 (East Nusa Tenggara)	To be adopt: EAFM Approach (Ecosystem approach to fisheries Management) Novelty or improvement: scale up of EAFM Approach		Formatted Table
2	Eco-system Approach to fisheries management in eastern Indonesia (FMA)-WWF	Eco-system Approach to Fisheries Management (EAFM) in Eastern Indonesia," protects Indonesia's coastal fisheries from overfishing, destructive fishing practices, and damaging terrestrial practices. The project will help improve the management of 5.5 million hectares of seascape, and move 400,000 tons of over-exploited fisheries to more sustainable levels.	WPP 715 (Tomini Bay, Maluku Sea, Halmahera Sea, Seram Sea and Berau Bay), 717 (Cendrawasih Bay and pasific ocean), and 718 (Aru Sea, Arafuru and East Sea)	To be adopt: EAFM Approach (Ecosystem approach to fisheries Management) Novelty or improvement: scale up of EAFM Approach		Formatted: Font: (Default) Arial, 9 pt
3	Enhancing the adaptation Capability of coastal communiity in facing the impacts of climate change in Negeri Asilulu, Ureng, and Lima of Leihitu District Center Maluku regency Maluku Province - HAI Foundation- Kemitraan/Partnership- AF (2020-2023)	1) To make fishing ground map which is integrated with the traditional knowledge of the local fishermen; 2) To repair the shallow water ecosystem for the resilience of the fishermen and alternative source of fish catch; 3) To develop alternative economic sources in the coastal areas which are resilient to the climate by improving fishery and marine technology; 4) To design and develop supporting facilities to anticipate coastal flooding and tidal waves, as well as supporting facilities for improving the sale values of the fishermen' catch	Negeri (Village) Asilulu, Ureng, and Lima of Leihitu District Center Maluku regency Maluku Province	To be adopt: Fishing Ground map Concept and floating net cage (Especially for vulnerable groups) Novelty or improvement: 1. Scale up of Fishing ground map concept and floating net cage 2. Climate resilience coastal services through PROKLIM, awareness dissemination of climate change impacts. (generation). Access to guality		Formatted: Font: (Default) Arial, 9 pt

				food and sources of income to reduce vulnerability. Connectivity of government program	
<u>4</u>	Capture fisheries and aquaculture development programs. District and Province Government (2017- 2022)	Development of capture fisheries and aquaculture in supporting increased production, the welfare of fishermen and cultivators, and the realization of a competitive and sustainable capture fisheries and aquaculture industry	Polewali Mandar, Maiene, Mamuju, Center Mamuju, Pasangkayu District West Sulawesi Province	Novelty: Strengthening the adaptive capacity of fishermen in dealing with impact of climate change in site project	Formatted: Font: (Default) Arial, 9 pt
5	Food assistance to families at risk of stunting - Province Government of west Sulawesi (2023)	1. Distribution of aid in the form of 10 eggs and 1 kg of chicken meat every month for 3 months 2. Counseling on consumption of nutritious food 3. Use of the vard for food crops	Polewali Mandar, Majene, Mamuju, Center Mamuju, Pasangkayu District West Sulawesi Province	Novelty: Distribution will be right on target to very_ vulnerable beneficiaries through data on coastal food houses and promote food self- sufficiency and awareness	Formatted: Font: (Default) Arial, 9 pt
<u>6</u>	Food Estate - Majene District (2022)	Support the Food Freedom Movement and the National Movement for Controlling Food Inflation in West Sulawesi Province. This program has managed 157 hectares of land and involved 10 farmer groups in developing crops in the Palawija and Horticulture sectors.	East Banggae Sub District, Majene District	Novelty: Encouraging food self-sufficiency in Coastal Food Houses through the use of yards and management of fishery products	Formatted: Font: (Default) Arial, 9 pt
Z	Galeso Village Community Partnership program, in Processing Mangrove Plants into Mangrove Flour - KEMENRISTEK and West Sulawesi University (2018)	Developing community capacity in utilizing mangrove fruit (Bruguiera gymnorrhiza) into economically valuable products, and forming MSME (small enterprise) mangrove product business clusters at the coastal community level.	<u>Galeso Village.</u> Polewali Mandar <u>District</u>	Novelty: Scale up of the diversity of sources of income and product processing through social enterpreneurship	Formatted: Font: (Default) Arial, 9 pt
<u>8</u>	Turtle conservation management - Sahabat Penyu (2013 - now)	Raise public awareness to protect turtle and sea turtle habitats through hatching and caring for hatchlings	<u>Galeso Village</u> <u>Polewali Mandar</u> <u>District</u>	Novelty: Increasing public awareness regarding sustainable management of coastal areas through coastal tourism villages as a form of building knowledge on climate change	Formatted: Font: (Default) Arial, 9 pt
2	Governance The use of gill nets (Samba) as an effort to reduce threats to the Coral Reef Ecosystem in the Pangkep KBA- Sabalana Islands by the Sulawesi Community Foundation - Burung Indonesia (2021-2022)	Carrying out the Management of the Utilization of Gill Nets (Samba) and increasing the economic value of fishery products as an Effort to Reduce Threats to the Coral Reef Ecosystem in Pangkep KBA-Sabalana Islands	<u>Sabalana Island.</u> Pangkajene Islands. <u>Regency</u>	The Mapping Fishing ground approach in the project will be used and its application developed in this project. In addition, this project succeeded in encouraging the diversification of fishermen's household income sources, through the development of women's group businesses.	Formatted: Font: (Default) Arial, 9 pt
<u>_10</u>	Program to increase catchment area by increasing coral reef habitat by the SKK Migas PT Pertamina Hulu Mahakam (2020)	This project encourages an increase in the fishing area of village fishermen through improving coral reef habitat in the form of fish apartments installed in survey locations. This activity was carried out in a participatory manner from planning, installation to monitoring.	<u>Tani Baru Village.</u> District Anggana <u>.</u> Kutai Kartanegara regency	Increasing community capacity in identifying areas and introducing fish apartments and developing floating net cages as a response to the impacts of climate change	Formatted: Font: (Default) Arial, 9 pt
				4	Formatted
					Formatted: Normal, Left, Indent: Left: 0 cm, Don't keep

with next

No	Project	Focus	Location	To Be Adopt
1	Project ISLME - GEF (Enabling transboundary cooperation for Sustainable management of the indonesian Seas)	To facilitate the implementation of fisheries management through an ecosystem and coastal approach in the ISLME area to ensure resource utilization through Trans-Boundary Diagnostic Analysis (TDA) and the development of a Strategic Action Program (SAP). The Implementation of this project targets certain types of fish, such as: Snaper, Grouper, Mangrove Crab, Crab and Lobster	WPP 713 (Central Java and East Kalimantan), WPP 573 (West Nusa Tenggara) and WPP 714 (East Nusa Tenggara)	EAFM Approach (Ecosystem approach to fisheries Management)
2	Governance The use of gill nets (Samba) as an effort to reduce threats to the Coral Reef Ecosystem in the Pangkep K&A-Sabalana Islands by the Sulawesi Community Foundation - Burung Indonesia (2021- 2022)	Carrying out the Management of the Utilization of Gill Nets (Samba) and increasing the economic value of fishery products as an	Sabalana Island, Pangkajene Islands Regency	The Mapping Fishing ground approact in the project will be used and its application developed in this project. In addition, this project succeeded in encouraging the diversification of fishermer's household income sources, through the development of women's group businesses.
3	Program to increase catchment area by increasing coral reef habitat by the SKK Migas PT Pertamina Hulu Mahakam (2020)	This project encourages an increase in the fishing area of village fishermen through improving coral reef habitat in the form of fish apartments installed in survey locations. This activity was carried out in a participatory manner from planning, installation to monitoring.	Tani Baru Village, District Anggana, Kutai Kartanegara regency	Increasing community capacity in identifying areas and introducing fish apartments and developing floating net cages as a response to the impac of climate change
4	Program Peduli - Social Inclusion by Sulawesi Community Foundation support from Kemitraan (2014-2020)	This project encourages social inclusion of marginalized communities in development. The approach used is through the Participatory Poverty Assessment and Monitoring (PPAM) and the involvement of viliage youth cadres in encouraging the improvement of basic rights services, business development and community socio-culture.	Kahayya and Bulo-bulo Village, South Sulawesi Province	The involvement of vulnerable group will use PPAM tools, so that beneficiaries of vulnerable groups an right on target and agreed by the parties in a participatory manner. In addition, encouraging an increase in the role of coastal youth cadres in the role of coastal youth cadres in facilitating and disseminating village community adaptive efforts to climar chaage.

84-91. The diverse experience and expertise of the consortium members is an advantage in implementing this project. Sulawesi Community Foundation as the lead consortium will focus on multi-stakeholder facilitation, collaborative, inclusive and participatory development. Agency of Research and Community service (LPPM) University of West Sulawesi, focuses on research collaboration and community service. YEKHALI and Mattirotasi Foundation, focus on coastal economic development, including assisting fishermen and technical capacity in dealing with climate change. Meanwhile, Sahabat Pulau Indonesia and Sahabat Indonesia Institute as local community partners that focus on community organizing.

G. Knowledge Management.

85-92. The knowledge management plan is carried out with two systems of applicative approaches that will be applied during the project, namely the skills and expertise management system and the practical community system. Both of these systems can be supported through the following activities: 1) The project has been designed to take into account the best practices that already exist, either through capacity building, workshops/trainings or study tours by involving people who have experience in it. Especially in maintaining sustainability and encouraging more people to adapt to climate change, for example in meeting the needs for food, water, natural resources and so on without damaging the existing ecosystem.

2) In the project, assistance personnel have also been included. Mentoring at the village level is one of the strategies, as the forefront of the field/community. In his daily life, the companion will not only accompany the community / community directly but will also make efforts to document and package: ideas, experiences, good practices, travel and development of projects at the community level for the benefit of the parties. It will also be provided with knowledge and skills related to documentation and practical knowledge based on digital.

3) In the body of the project structure is also made in particular. Later there will be someone whose job is to manage knowledge (knowledge management) during the project. The forms of management results can be in the form of documentation to web platforms, social media (facebook, Youtube, Instagram, twitter) news, podcasts, research results, journals, reports, books, fact sheets and films / photos.

4) Project implementation is also supported by information technology services with various service features to provide information, updating databases intended as information exchange spaces, learning reference materials from facilitation processes during the project.

5) Providing a place for communities to gather and exchange ideas, knowledge and experience in managing coastal areas sustainably.

6) The programme will also be coordinated through agencies within the local network in the project area. Project management will open the door to communication as much as possible with parties including stakeholders in order to collaborate for the management of knowledge that develops and is gained during the project.

H. The consultative process,

86-93. Consultations have also been conducted. This consultation process is carried out in a participatory manner to identify the interests of each beneficiary which will then be optimally accommodated in the proposal of the project.



87-94. Key stakeholders in the important role in climate change adaptation projects at the Provincial Government level are Bappeda, Marine and Fisheries Service, Environment Agency, Community and Village Empowerment Service (DPMD). The Consultation process was carried out with the head of the West Sulawesi Maritime and Fisheries Service. The topics of consultation included the impacts of climate change on the coast of West Sulawesi and how to build resilience in coastal communities against the impacts of climate change. The challenge of building resilience is the high stunting problem in West Sulawesi, and coastal communities are the biggest contributors. The project approach and plan are expected to be able to answer the problems and challenges facing the impacts of climate change that are occurring on the coast.

- 88.95. District level (Majene, Mamuju and Polmas) key stakeholders are Bappeda, Fisheries Service, Agriculture Office, Environment Agency, Women and Children Empowerment Service, Agriculture Office, Community and Village Empowerment Service (DPMD), Regional Disaster Management Agency (BPBD). The issues found at the district level are: Adaptation programs for the community are still minimal, the government is more focused on mitigation programs; remain weak on integrated development policies; Disaster responsiveness is still important to be at the district level, because the West Sulawesi Province is very vulnerable to disasters.
- 89.96. Local NGOs and Universities in West Sulawesi will be involved and become local partners driving climate change adaptation in coastal areas at the project site driven by the Blue Line Consortium. The topic of discussion concerns the vulnerability of coastal communities, the efforts that have been

made and how to build and enhance the roles of stakeholders.

- 90.97. Consultation process were carried out with Youth groups, women (especially representatives of women's group "Bahari"), fishermen's groups and village governments, issues at the site level are economic issues, women's roles and capabilities, disasters and the impact of climate change have been felt by fishermen groups regarding changes in the schedule of fishing activities, fishing areas have been far out, fishing results have begun to decrease. Women's and youth groups are still looking for solutions economic empowerment in dealing with climate change. Village governments in responding to climate change is still not familiar, the program for vulnerable groups is only in the form of direct cash assistance. Based on the issues that have been discussed, then elaborated into a concept note to support the strengthening of vulnerable groups, women, youth and policy support at the village level in order to increase resilience to the impacts of climate change.
- 91.98. Based on observations and discussions with Sahabat Pulau Institute, ecotourism has a good potential to be developed in Tonyaman Village and Galeso Village (location map image) Currently the ecotourism potential in the two villages is routinely visited by the surrounding community. In the tonyaman village area there are several small islands in the coastal area, including Battoa Island, Deadea Island, Gusung Toraja Island and Tanggnga Island. Productive economic activities are also carried out by village women in the fishing village of Battoa Island, namely the processing of seaweed into processed food products that have added value to the household economy of the villagers.
- 92.99. This project will also encourage the strengthening of the implementation of the Climate Village Program (ProKlim) at the intervention site by involving community elements and stakeholders in the village in this case the village government, fishermen groups, farmers, and marginalized groups such as youth and women. In 2020 one hamlet in Tonyaman Village, namely Tonyaman hamlet, has been registered in the National Registry System for Climate Change Control as a ProKlim location. The National Registry System for Climate Change Control is a system of recording data and providing information on climate change control in Indonesia.

I. Justification for funding requested, focusing on the full cost of adaptation reasoning.

- 93.100. The costs in this project are used to finance the three components of this project; first, strengthening food security and livelihoods for coastal communities in the face of climate change; second, increasing the capacity of coastal community groups in climate change adaptation strategies; third, strengthening the collaboration of coastal communities and stakeholders in climate change adaptation. To finance the three components of this project, the Adaptation Fund will be fully funded.
- 94-101. A total of 51 activities were formulated to provide economic and social benefits for people who work as fishermen and live in coastal areas. In addition, this project will provide environmental benefits in nine villages in the West Sulawesi region.
- 95.102. The direct beneficiaries of this project are vulnerable communities around the coast of West Sulawesi Province. The project will build their individual and institutional capacities to adapt to climate change and protect their livelihoods.

Baseline (Without project)

- 96.103. The fisheries sector is one of the contributors to income for the economy in the 3 project locus districts. Based on BPS data in 2021, capture fisheries production in 3 locus regencies reached 53,839.49 tons, the largest in Polewali Mandar Regency reaching 25,243.76 tons, Mamuju Regency 20,765.73 tons and Majene Regency reaching 7,830 tons. Types of fish catch are dominated by types of tuna, skipjack, tuna, kite, fragility, and flying fish. However, this sector is one of the most affected by the impacts of climate change.
- 97-104. Community dependence is still very high on fishing activities, which in total reached 13,222 fishing households in 9 project location villages. In addition, the majority of the fleet used are small boats and outboard motors as well as simple fishing gear. This condition is classified as vulnerable for fishermen when dealing with the impacts of climate change. Some of the impacts felt by fishermen in 9 target villages are; It is difficult to determine the fishing area, It is difficult to determine the fishing season, Increased risk of fishing and the decline in the quality of the population's water sources.
- 98-105. To intervene in the problems that occur at the intervention site, four project outcomes are formulated based on the results of the analysis of the previous conditions.

99.106. Financing in outcome 1, overcoming the impacts of climate change experienced by

fishermen in the project location in the form of changes in migration and fish seasons. The final result of the adaptation strategy that is built is that fishermen are able to determine the catchment area based on map observations, fish seasons, local knowledge and the use of technology. The second is to present a new catchment area that is able to withstand climate change (CR3). The third is the reduced cost of fishing fishermen due to the uncertainty of the catchment area. And finally, with the use of technology, fishermen know extreme weather conditions, thereby reducing the risk of going to sea far away and having an affordable alternative catchment area.

- 100.107. Financing in outcome 2, the adaptation strategy built is to increase the value of fishery products (end products), sources of income for vulnerable groups (fish cultivation and enlargement), improve household food quality (reduce the risk of stunting). The end result impacts the economic and food security of coastal communities in the face of climate change.
- 101.108. Financing in outcome 3. Adaptation strategies must be built through collective (Socio-Psicological) consciousness and action. The strategy is built through increasing the knowledge and institutional capacity of coastal communities in the face of climate change impacts, sustainable coastal management and disaster response. The involvement of various actors in the project village is the key to success, ranging from the Government, fishing groups, women, vulnerable groups, and youth groups. In addition, this outcome also encourages the Early Warning System against disasters.
- 102.109. Financing in outcome 4. The adaptation strategy is built in the form of legitimacy and variations of support that will strengthen the adaptive capacity of the project location village. This is a form of sustainability strategy from every adaptation intervention carried out by the project. Variations of support are obtained from village funding and synergy of government sectoral programs that are responsive to climate change in reducing poverty and stunting as well as efforts to improve the management of coastal environmental services that are resistant to the impacts of climate change.

J. Sustainability of the project/programme

- 103.110. This project encourages the elaboration of stakeholders in responding to the impacts of climate change (Component 3). Internalization efforts will be carried out through multi-stakeholder facilitation, promotion and learning and knowledge campaigns resulting from this project to be adopted in climate change adaptation action plans, so that similar programs receive budgeting support from the regions. At the village level, we will encourage climate change adaptation policies and action plans as a commitment of Climate Villages or Proklim and encourage funding through village budgets that support the realization of adaptation action plans at the village level.
- 104.111. Food sustainability and sources of livelihood (Component 1) are carried out through the development of Coastal Food Houses as food centers and product processing managed by women's groups. This activity will be aligned with empowerment and food security programs in villages, both through BUMDES, PKK and other mutually agreed entities. This of course allows for development support from other sources, such as village funds, the marine and fisheries service and the district Food Security Service. In addition, strengthening is also carried out for the managers of the Food House to form independence, in the form of collective business management training, product processing, and marketing.
- 105.112. The organization of fishermen groups will continue to be optimized during the project and facilitate group registration at the district government. The registration of the group will make it easier to support the development of fisherman group activities/businesses. The organizing approach will be strengthened as a step towards awareness of the impact of climate change, as well as participatory processes in problem identification and action solutions. This will lead to the independence of fishermen groups in dealing with problems including climate change. In addition, the capacity of fishermen groups will be integrated with business development driven by women and vulnerable groups.
- 106.113. Each project activity will involve village youth cadres, including capacity building. This builds insight and is a form of awareness of the threat of climate change in the village. Youth cadres act as organic facilitators in the design of this project, so they are expected to build sustainability after the project is finished. The involvement of coastal youth cadres is organized to be able to encourage adaptive improvement of rural communities, one of which is through the management of coastal information service shelters. The shelter will be a hub for coastal youth activities, from providing weather

and disaster information, creating climate change promotions and campaigns, basic services, to coastal ecotourism development initiatives. This is very possible to do, considering the large number of youth literacy community movements that are developing in 3 project districts.

- 107.114. Social Sustainability: This project is designed to be consistent with the Adaptation Fund's social framework. Community participation in the project village will be actively involved, starting from project preparation, implementation, monitoring, to project completion. Project interventions will be internalized to the community so that after the completion of the project, it can increase the resilience of rural communities to climate change. In addition, this project also encourages an increase in disaster emergency response, so that rural communities have knowledge and readiness in responding to disasters that occur.
- 108.115. Institutional Sustainability: This project encourages institutional and capacity building at the community level. The institutional strengthening is carried out through a multi-stakeholder organizing, training, and facilitation process in order to independently be able to develop networks to support the development of their institutions. It is hoped that this will open cooperation with stakeholders, both government and private sector that support access to technology, programs, capital and others. In addition, they are able to convey their aspirations in every Village Development Deliberation or other forum that supports the sustainability of their activities. On the other hand, this institution is also prepared as a manager of facilities built during the project.
- 109.116. Financial Sustainability: This project promotes diversity and improvement of livelihoods through technology development and yield processing. The involvement of women in this project will contribute to household income through activities to process catches that increase the value of the goods produced. On the other hand, the use of apartments, fish encroachment and new catchment area maps, can further increase economic resilience in the face of climate change.
- 110.117. Environmental Sustainability: The fish apartments produced by this project are not only a new catchment area for fishermen, but also contribute to the improvement of coral reef habitat. This project also encourages capacity building related to integrated Coastal Management and waste treatment. In terms of policy, with the proclim action plan, it will further strengthen development efforts in villages that support ecosystem sustainability.

K. The environmental and social impacts and risks

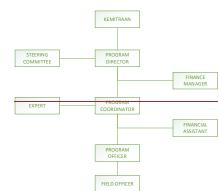
- 111.118. Based on the description of the risk analysis of the implementation of the program, the initial screening of this program concluded that there was a potential for minor risks, small scale, not potentially widespread and could be easily overcome with uncomplicated but adequate mitigation measures. Therefore, according to the risk categorization of Adaptation Fund ESP Guidance, the scale of the potential risk is classified into Category B. Where there is a potential risk on a minimal scale.
- 112.119. This proposal on annex 2, describes the design of risk management planning that will be implemented as a form of risk mitigation and implementation of the Environmental and Social Policy of Adaptation Fund ensurance
- 113.120. The negative impact that may arise from this project is the involvement of vulnerable groups that are not on target, if the assessment and participation processes do not go well. Therefore, this project needs to carry out an in-depth assessment and mapping of actors.
- 114.121. Another negative impact is the potential for fish apartment locations to be accessed by other fishermen who are not direct beneficiaries of the project. This will be anticipated through arrangements from the village government and groups, as well as monitoring developments and receiving benefits from fish apartments. The location of the fish apartment will be adjusted to an easily accessible location, so that the monitoring process is easy to do.
- 115.122. The development of fishery product diversification will cut the chain of sales of fish caught by fishermen. This impact will be felt by collectors or wholesalers, but the target group will feel the added value of the fishery products.

Checklist of environmental and social principles	No further assessment required for compliance	Potential impacts and risks – further assessment and management required for compliance
Compliance with the Law	The project implementation will ensure that all activities comply with the law, and in principle, the project implementer will ensure that all licensing components follow the applicable regulations. Every permit will follow the regulations written in Part II - D & E on this project concept note. Therefore, there are no risks and negative impacts arising from the project, so no further assessment is needed	None
Access and Equity		 At the output of the catchment area map and the new catchment area through the apartment can be fully accessed by fishermen. The potential risk that will occur is competition for fishing with large fishermen or industry in the catchment area there is a limited number of floating net cages in each village which is adjusted to the ecosystem conditions. This risks causing social jealousy from people who are not the direct beneficiaries. open arrangements are needed regarding the appropriate beneficiaries There is a risk that fishermen depend on traders in the form of debt or something like that. This has the risk of reducing fishermen's participation in food home development activities and product diversification
Marginalized and Vulnerable Groups	None	The project that will be implemented will not harm vulnerable groups in fact this project will target vulnerable groups as direct beneficiaries. However, there is no detailed data on vulnerable groups at the target locations. For this reason, further assessment is needed
Human Rights	The project will respect and, if possible, promote international human rights. Promoting human rights will be achieved by creating awareness with everyone involved in the project, including planning, implementation, monitoring, and evaluation. The International Declaration of Human Rights became the guiding principle for the entire project. So, it does not require further assessment of compliance	None
Gender Equality and Women's Empowerment	None	The project is designed to comply with the principles of gender equality. Men and Women will certainly have the same opportunity to be involved in the project. Each project structure and activity carried out will involve as much as 30%. Women's empowerment will have its own activities that have been designed in the project. However, it is very important to know to what extent women's groups have been involved in empowerment programs implemented by local governments and to what extent women's groups have been involved in decision-making processes at both the family and village levels. So, further compliance assessment is needed .
Core Labour Rights		The proposed project will meet the required work standards determined by international and national standards. The ILO labor standards are stated in the Declaration of Principles and Fundamental Rights and Rights in 1998. Meanwhile, the National standards follow the fulfillment of rights for workers such as health insurance, work safety, and others. Thus, the project will incorporate the core ILO labor standards in the design and implementation of the project or program and create awareness among all involved on how these standards are applied. Apart from that, this project will also follow Law No. 11 of 2020 concerning Cipta Kerja, which includes how employment is regulated Mapping and identification of catchment areas and installation of fish apartments are carried out in a participatory manner. there is a risk of accidents arising from bad weather, insufficient safety equipment, inadequate fleet. These risks will be

		anticipated through good preparation.
Indigenous Peoples	The proposed project in the target location does not have any indigenous peoples, so no further assessment is required	None
Involuntary Resettlement	In the target location project , there are no activities to move houses, loss of assets or access that lead to sources of income or livelihoods of the community, public facilities. So, no further assessment is required.	None
Protection of Natural Habitats	None	Installation of fish apartments and mapping of fishing areas will be adjusted to the conditions at the project site, including suitability for protected areas. This project requires an assessment of the suitability of marine protected areas and fishing areas in accordance with applicable regulations.
Conservation of Biological Diversity		Coastal resilience with this proposal the program not only focuses on human resilience, but also considers appropriate biodiversity.
		 Potential risks: At the target location of the project in one village, namely Tonyaman Village, it is very famous for the potential for turtle conservation, this is very important to ensure biodiversity protection to the community. The environment and ecosystem towards the construction of tourist facilities in the village area will become tourism.
		 Requirement: It is necessary to strengthen socialization at the village level or the village government must have village regulations to maintain the potential of sea turtles Every development of tourism development in the coastal area is importan to have a UKL-UPL document
Climate Change	The proposed project does not add to its positive contribution to climate change; precisely through this program's so that communities can adapt to the impacts of current climate change. So, there is no further assessment Needed	None
Pollution Prevention and Resource Efficiency	The project does not produce pollutants or waste production, fish apartment use environmentally friendly materials that become new habitat for fish, so no further assessment is required.	None
Public Health	There is no risk to public health from program. Program activities will continue to be sure not to put public health and safety in danger state by following the relevant applicable Law and regulation.	
Physical and Cultural Heritage	The proposed project poses no threat to physical and cultural heritage in any selected communities being targeted. so no further assessment is required	None
Lands and Soil Conservation	In the implementation of the project there are no activities that damage soil conservation, damage underwater ecosystems, even this project will improve marine ecosystems. so no further assessment is needed	None

PART III: IMPLEMENTATION ARRANGEMENTS

A. Describe the arrangements for project / programme implementation.



Structure	Duties and responsibilities	Explanation
Steering- Committee	The Steering Committee (SC) will oversee the entireprogram implementation to ensure that the facilities and mechanisms have run the program effectively so as to achieve the desired results, whilealso representing the voices of stakeholders who are not directly responsible for the project. In the process- of running the project, SC will provide technical guidance and advice to- implementation programme	Steering Committees that will be involved include: National- Governments, Provincial Governments, Local Governments, Village Governments, Academics, and civil society, National- governments, they are: Ministry of Environment and Forestry (KLHK), Ministry of Marine and Fisheries (KKP), and Ministry of Public Works (PUPR) and -Provincial and District Governments
Program	 Together with the EE in selecting PMU 	The Program Director is the Program leader whowill be-
Director	2. Together with PMU, the Program Implementation Plan will be prepared as aguide for implementing the program 3. Ensure that the program is carried out inaccordance with the	responsible for the National Implementing Entity through reporting results
	objectives 4. Together with the Kemitraan in monitoringprogress and results of achievement	
	5. Coordination Program progress and programproblems to the Steering Committee	
Finance Manager Expert	The Finance Manager will be responsible for financial and administrative management for the overall implementation of the program Will be responsible for studies:	Is a team of experts in their respective fields thatare tailored to
	Happing the fishing ground area, 2. Monitoring & Evaluation Specialist, 3. Social gender Specialist, 4. Coral Reef Restoration 5. Fish Cultivation and seaweed	the Program Plan
Program- Coordinator	1. Coordination with Outcome Leader Componentin implementing the program	
	Coordination with provincial and districtgovernments Ensuring the course of the program is in accordance with the goals and results to beachieved	
Financial Assistant	4: Report the program results in the ProgramDirector Financial Assistance will be responsible for financial and administrative- management for program implementation in accordance with the direction of the Program Coordinator	
Program- Officer	1. Together with the Coordinator Officer, theprogram implementation plan is planned as aguideline for implementation	
	 ensure that the program is carried out inaccordance with the objectives 	
	3. coordination of program progress and programproblems with the Program Coordinator	
	 Coordination with the District Government 	
Field Officer	Communication with the community Coordinator Officer	The intended beneficiaries include: FishermanGroups, Women and Vulnerable

Formatted: Centered	
Formatted: Body Text, Centered, Tab stops: Not at 3 cm	.17
Formatted: Body Text, Centered, Tab stops: Not at 3 cm	.17
Formatted: Body Text, Centered, Indent: Left: 0 cm, Right: 0 cm	
Formatted: Body Text, Centered, Space Before: 0 pt	
Formatted: Body Text, Centered, Tab stops: Not at 3 cm	.17
Formatted: Body Text, Centered, Space Before: 0 pt, No bullets or numbering	
Formatted: Body Text, Centered, Indent: Left: 0 cm, Right: 0 cm	
Formatted: Body Text, Centered, Tab stops: Not at 3 cm	.17
Formatted: Body Text, Centered, Indent: Left: 0 cm, Right: 0 cm, Space Before: 0 pt, Line spacing: single	
Formatted: Body Text, Centered, Tab stops: Not at 3 cm	.17
Formatted: Body Text, Centered	
Formatted: Body Text, Centered, Line spacing: single No bullets or numbering, Tab stops: Not at 0.54 cm	e,
Formatted: Body Text, Centered, No bullets or numbering, Tab stops: Not at 0.54 cm	
Formatted: Body Text, Centered, Space Before: 0 pt, No bullets or numbering, Tab stops: Not at 0.54 cm	
Formatted: Body Text, Centered, Tab stops: Not at 3 cm	.17
Formatted: Body Text, Centered, No bullets or numbering	
Formatted: Body Text, Centered, Indent: Left: 0 cm, Right: 0 cm	
Formatted: Body Text, Centered, Space Before: 0 pt, Line spacing: single, No bullets or numbering	
Formatted: Body Text, Centered, Space Before: 0 pt, No bullets or numbering	
Formatted: Body Text, Centered, Tab stops: Not at 3 cm	.17
Formatted	
Formatted	
Formatted	[
Formatted	
Formatted	
Formatted	
Formatted	

B. Describe the measures for financial and project / programme risk management.

Risk	Level	Proposed mitigation measures
It is difficult to coordinate activities with the many institutions- involved, both government and non-government.	Medium	Clarify the role of each stakeholder in the project and establish effective- coordination.
The fishing community did not want to actively participate in the- project.	Medium	Develop a participatory approach in the project, from planning to implementation and prove the success of the program through pilot projects.
Some of the technologies that will be utilized in the project are new- to-fishermen, including new knowledge such as fleating cages and fish apartments, so it may be difficult for them to adopt quickly.	Low	Train fishermen to use technology and introduce new knowledge in a- method that is easily understood by fishers who benefit from the program
Due to the involvement of multiple institutions in the project, there- may be a risk of financial liability	Low	Develop standard operating procedures for using detailed project- budgets and train all partners to understand these standards.
Limited baseline data needed in the project, especially to understand the current condition of the target location	Low	Conduct baseline studies
Bad weather on the coast where the project is located may interfere- with the implementation of project activities.	Low to- Medium	Conduct a condition analysis on the project site to understand the risks- arising from bad weather and adjust the materials needed in the project
C. Environmental and social risk manag	ement, ir	h line with the Policy of the Adaptation Fund.
Risk Identification	Risk	evel Mitigation action

Adjustments to existing government development planning	Low	Involvement of Local Governments in the preparation and
		development of action plans
Lack of commitment to develop coordination (whether from provincial,	Medium	Involvement of Provincial and District Governments as Steering
district, or village governments that intervene)		Commite
Lack of commitment and consistency in the application of the latest	Medium	Provide recommendations for the results of program studies to the
methods and technologies		Provincial and District Governments
Long administrative procedures in the physical improvement of the	Low	Participation and involvement of CSOs and NGOs in program-
environment		implementation
Adjustment of government time in drawing up strategic plans (before-	Medium	Preparation of project work plans involving provincial and district
and after the project)		governments
Climate change adaptation scenarios that are not detailed enough to-	Low	The use of SIDIK as a media for coastal areas in government
the provincial and district levels in making decisions		decision making
Lack of commitment of local governments in integrating climate change	Low	Provide supporting recommendations in the preparation of legal
adaptation into development plan products		products for regional development plans
Climate change adaptation plans are not a priority for governments	Low	Local government engagement on climate change adaptation
today		awareness
Lack of commitment from coastal communities on climate change	Low	Capacity building of local communities
adaptation		

D. Monitoring & Evaluation plan

Monitoring and evaluation will be carried out periodically every three months by the Steering Committee as an advisor program. The results of the evaluation will be used as a guideline for improving the implementation of activities. Monitoring and evaluation will be carried out by an independent party each year, unless otherwise-specified by the Adaptation Fund and partnership. The results of the evaluation will be used as recommendations-for improvement and preparation of the annual work plan and if necessary, adaptation will be carried out following-the latest local/central government policy directions (if any).

Activities	Budget (USD)	Time	Description							
Baseline and endline 2.000 Survey		Start and end of project	Report							
Triwulan Monitoring	8.000	Every three months	Meeting and report							
Annual Monitoring	6.342	Annual	Site Visit and report							
Final Evaluation Report	1.678	End of Project	Site Visit and report							
Audit Report	6.040	Annual	Report							

	Formatted: Centered	
	Formatted: Body Text, Centered, No bullets or numbering	
	Formatted: Body Text	
	Formatted: Body Text, Centered	
	Formatted: Body Text, Centered, Right: 0 cm, Space Before: 0 pt, No bullets or numbering	
	Formatted: Body Text, Centered, Indent: Left: 0 cm, I spacing: single	Line
//	Formatted: Body Text, Centered, Indent: Left: 0 cm, Space Before: 0 pt	
	Formatted: Body Text, Centered, Indent: Left: 0 cm, I spacing: single	Line
	Formatted: Body Text, Centered, Indent: Left: 0 cm, Right: 0 cm, Line spacing: single	
///	Formatted	[
())	Formatted	(
	Formatted	(
	Formatted	
///////	Formatted	[
	Formatted: Body Text, Centered, Indent: Left: 0 cm	
	Formatted	
	Formatted	
	Formatted	
()))))	Formatted	[
	Formatted	
$\langle \rangle$	Formatted	[
$\langle \rangle$	Formatted	
$\langle \rangle \rangle$	Formatted: Body Text, Right: 0 cm	
$\langle \rangle \rangle$	Formatted: Body Text, Centered	
.)//	Formatted: Body Text, Centered	
//,	Formatted: Body Text, Centered	
/	Formatted: Body Text, Centered	
````	Formatted: Body Text, Centered	

# E.B. Include a results framework for the project proposal, including milestones, targets and indicators, including one or more core outcome indicators of the Adaptation Fund Results Framework, and in compliance with the Gender Policy of the Adaptation Fund.

Expected results	Indicators Basic Data Targets		Targets	Verification Tools	Milestones	AF Strategic Result Framework
Complete Objective: Impro	ving the resilience of communities through the sup	port of collaborat	ive action of stakeholders on the impacts of climate change			
- Increase adaptive capacity of fisherman and vurnerable groups in livelihood in response to climate change       - 3 vulnerable groups for cultivating shallow water fish         Increasing climate resilience of coastal rural community organizations and networking with stakeholders       - Active coastal community organizations and networking with stakeholders         - Early warning system mechanism in village project       - Management of environmental services in response to climate change         - Management of environmental services in response to climate change       - 3 government policies or program support				- Report of study and research result - Project M&E report - Annual report - Activity Documentation - copies of government policy or program documents	During, post, and within project implementation	
Component 1: Strengthenir	ng food security and livelihoods for coastal commun	ities in the face o	f climate change			
Strengthened the adaptive capacity of fisherman in the face of changes in migration and fish seasons	Number of fishing communities whose adaptive capacity increases in accessing livelihood sources	Will be completed during the research	<ul> <li>Increased adaptive capacity of fisherman in determining catchment areas on a regular basis using local knowledge and tehnology</li> <li>Reduced fishing operational costs caused by uncertain fishing areas (20%)</li> <li>Increased fishing spots</li> </ul>	- The report of study - M&E report - End Year Report	During, post, and within project implementation	Outcome 6
Increased the diversity of livelihoods and income sources in vurnerable groups at the project site	s and income Percentage of vurnerable groups who have access to new sources of livelihood during the during the sources of livelihood sources of livelihoo		- The report of study - M&E report - End Year Report	During, post, and within project implementation	Outcome 6	
Component 2: Capacity bui	Iding of coastal community groups in climate chang	e adaptation stra	tegies			
Increased awareness and capacity of coastal communities in climate change adaptaion strategies	<ul> <li>Number of coastal village communities who have increased awareness and capacity of coastal communities in climate change adaptation strategies</li> <li>Existence of an early warning system mechanism for disasters impacted by climate change in project location</li> </ul>	Will be completed during the research	Participatory climate change vulnerability and risk survey in village project     The role of 12 coastal community institutions (Fishermen and Youth) is increasing in     the efforts of climate change adaptation strategies     900 Communities village in the project site increase their knowledge of coastal     village development in response to climate change and disaster response     the existence of disaster information services and basic services managed by youth     (Early Warning System)     - community participation in village development deliberations and encouraging     efforts to adapt to climate change	- The report of activity - M&E report	One year after project implementation	Outcome 1 Outcome 2 Outcome 3
Component 3: Strengthening the collaboration of coastal communities and stakeholders in climate change adaptation						
Establishmented of multistakeholders elaboration action and policy support in response to the impact of climate change	<ul> <li>- Number of cross sectoral government policy or program support</li> <li>- Number of knowledge products disseminated</li> <li>- Improved management of environmental services (Mangrove and coral Ecosystem) in response to climate change</li> </ul>	Will be completed during the research	<ul> <li>- 3 villages received program support for Climate Village (PROKLIM)</li> <li>- 3 Government policies or programs sector</li> <li>- Ecotourism management based on environmental services in response to climate change</li> <li>- Monthly publications and campaigns with relevan topic of climate change</li> </ul>	<ul> <li>The report of activity</li> <li>M&amp;E report</li> <li>copies of government policy or program documents</li> <li>Website or Social Media</li> </ul>	During, post, and within project implementation	Outcome 3 Outcome 4 Outcome 5

# F.C. Demonstrate how the project / programme aligns with the Results Framework of the Adaptation Fund

				Grant Amount			
Project Objective (s)	Project Objective Indicator (s)	Fund Outcome	Fund Outcome Indicator	<u>(USD)</u>	-		Formatted: Font: 9 pt
Strengthening food	- Number of fishing communities		6.1. Percentage of households			$\sum$	Formatted: Font: (Default) Calibri, 9 pt, Font color: Black
security and livelihoods for coastal communities in the	whose adaptive capacity increases in accessing livelihood sources - Percentage of vurnerable groups	AF Outcome 6: Diversified and strengthened livelihoods and sources of income for vulnerable	and communities having more secure access to livelihood assets 6.2. Percentage of targeted	<u>305.513</u>		<i>.</i>	Formatted: Widow/Orphan control, Adjust space between Latin and Asian text, Adjust space between Asian text and numbers
face of climate change	who have access to new sources of livelihood	people in targeted areas	population with sustained				Formatted: Font: (Default) Calibri, 9 pt, Font color: Black
			climate-resilient alternative livelihoods			\	Formatted: Widow/Orphan control, Adjust space between Latin and Asian text, Adjust space between
	Number of coastal village communities who have increased awareness and capacity of coastal communities in climate change adaptation strategies	AF Outcome 3: Strengthened awareness and ownership of adaptation and climate risk reduction processes at local level	3.1. Percentage of targeted population aware of predicted adverse impacts of climate change, and of appropriate responses				Asian text and numbers
<u>Capacity building of</u> coastal community		AS O I care 2: Characterized				<	Formatted: Font: (Default) Calibri, 9 pt, Font color: Black
groups in climate change adaptation strategies	Number of local and village government stafff with improved capacity to respond climate change	AF Outcome 2: Strengthened_ institutional capacity to reduce risks_ associated with climate-induced_ socioeconomic and environmental_ losses_	2.1. Capacity of staff to respond to, and mitigate impacts of, climate-related events from targeted institutions increased	<u>325.800</u>			Formatted: Widow/Orphan control, Adjust space between Latin and Asian text, Adjust space between Asian text and numbers
	Existence of an early warning system mechanism for disasters impacted by climate change in project location	chanism for disasters impacted by					
	<u>Number of villages received program</u> support for Climate Village (PROKLIM)	AF Outcome 3: Strengthened awareness and ownership of adaptation and climate risk reduction processes at local level	3.2. Percentage of targeted population applying appropriate adaptation responses				
Strengthening the collaboration of	Number of Cross sectoral government policy or program support	AF Outcome 4: Increased adaptive capacity within relevant development sector services and infrastructure assets	4.1. Responsiveness of development sector services to evolving needs from changing and variable climate		•	<	Formatted: Font: (Default) Calibri, 9 pt, Font color: Black
coastal communities and stakeholders in climate change adaptation	Management of environmental services in response to climate change based on Ecowisata	AF Outcome 5: Increased ecosystem resilience in response to climate change and variability-induced stress	5. Ecosystem services and natural resource assets maintained or improved under climate change and variability- induced stress	<u>179.821</u>			Formatted: Widow/Orphan control, Adjust space between Latin and Asian text, Adjust space between Asian text and numbers
	Monthly publications and campaigns with relevan topic of climate change	AF Outcome 3: Strengthened. awareness and ownership of adaptation and climate risk reduction processes at local level	3.1. Percentage of targeted population aware of predicted adverse impacts of climate change, and of appropriate responses				

Project Objective (s)	Project Objective Indicator (s)	Fund Outcome	Fund Outcome Indicator	<del>Grant Amount-</del> <del>(USD)</del>
Strengthening food- security and- livelihoods for coastal- communities in the- face of climate change	-Number of fishing communities- whose adaptive capacity increases in- accessing livelihood sources -Percentage of vurnerable groups- who have access to new sources of livelihood	AF-Outcome 6: Diversified and- strengthened livelihoods and- sources of income for vulnerable- people in targeted areas	6.1. Percentage of households- and communities having more- secure access to livelihood- assets 6.2. Percentage of targeted- population with sustained- climate resilient alternative- livelihoods	<del>305.513</del>
Capacity building of.	Number of coastal village- communities who have increased- awareness and capacity of coastal- communities in climate change- adaptation strategies	AF-Outcome 3: Strengthened- awareness and ownership of- adaptation and climate risk. reduction processes at local level	3.1. Percentage of targeted- population aware of predicted- adverse impacts of climate- change, and of appropriate- responses	
Capacity building of coastal community- groups in climate- change adaptation- strategies	Number of local and village- government stafff with improved- capacity to respond climate change	AF Outcome 2: Strengthened- institutional capacity to reduce risks- associated with climate induced- socioeconomic and environmental- losses	2.1. Capacity of staff to- respond to, and mitigate- impacts of, climate related- events from targeted- institutions increased	325.800
	Existence of an early warning system- mechanism for disasters impacted by- climate change in project location	AF Outcome 1: Reduced exposure to climate related hazards and threats	1.2. Relevant threat and hazard information generated- and disseminated to- stakeholders on a timely basis	
Strengthening the collaboration of coastal communities and stakeholders in climate change- adaptation	Number of villages received program- support for Climate Village (PROKLIM)	AF Outcome 3: Strengthened- awareness and ownership of- adaptation and climate risk- reduction processes at local level	3.2. Percentage of targeted- population applying appropriate adaptation- responses	
	Number of Cross sectoral government policy or program support	AF Outcome 4: Increased adaptive- capacity within relevant- development sector services and- infrastructure assets	4 <del>.1. Responsiveness of development sector services- to evolving needs from- changing and variable climate</del>	
	Management of environmental- services in response to climate- change based on Ecowisata	AF Outcome 5: Increased ecosystem- resilience in response to climate- change and variability induced- stress	5. Ecosystem services and matural resource assets- maintained or improved under- climate change and variability- induced stress	<del>179.821</del>
	Monthly publications and campaigns- with relevan topic of climate change	AF Outcome 3: Strengthened- awareness and ownership of- adaptation and climate risk- reduction processes at local level	3.1. Percentage of targeted- population aware of predicted- adverse impacts of climate- change, and of appropriate- responses	

Project Outcome (s)	Project Outcome indicator (s)	Fund Output	Fund Output Indicator	Grant Amount (USD)	
Strengthened the adaptive capacity of fishermen in the face of changes in migration and fish seasons	<ul> <li>Increased adaptive capacity of fisherman in determining catchment areas on a regular basis using local knowledge and tehnology</li> <li>Reduced fishing operational costs caused by uncertain fishing areas (20%)</li> <li>Increased fishing spots</li> </ul>	Output 6.1. Targeted individual and community livelihood strategies strengthened in relation to climate change impacts, including variability	6.1.1. No. and type of adaptation assets (tangible and intangible) created or strengthened in support of individual or community livelihood strategies	117,572	
Increased the diversity of livelihoods and income sources in vulnerable groups at the project site.	<ul> <li>New sources of income for vulnerable groups</li> <li>The role of women in increasing income and fulfilling household food for fishermen is increasing</li> <li>Increasing the value of fishery products through end product diversification</li> </ul>	Output 6.1. Targeted individual and community livelihood strategies strengthened in relation to climate change impacts, including variability	6.1.2. Type of income sources for households generated under climate change scenario	187,941	
	Participatory climate change vulnerability and risk survey in village project	Output 1.1. Risk and vulnerability assessments conducted and updated	1.1.1. No. of projects/programmes that conduct and update risk and vulnerability assessments (by sector and scale)		
Increased Awareness and Capacity of Coastal Communities in Climate Change Adaptation Strategies.	<ul> <li>The role of 12 coastal community institutions (Fishermen and Youth) is increasing in the efforts of climate change adaptation strategies</li> <li>Number of Communities in the project site increase their knowledge of coastal village development in response to climate change and disaster response</li> </ul>	Output 3.2. Strengthened capacity of national and subnational stakeholders and entities to capture and disseminate knowledge and learning	3.2.1 No. of technical committees/associations formed to ensure transfer of knowledge	325,800	
	Improved capacity of local and village government stafff to respond climate change	Output 2.1: Strengthened capacity of national and sub-national centers and networks to respond rapidly to extreme weather events	2.1.1. No. of staff trained to respond to, and mitigate impacts of, climate-related events (by gender)		
	The existence of disaster information services and basic services managed by youth (Early Warning System)	Output 1.1. Risk and vulnerability assessments conducted and updated	1.1.2. No. of early warning systems (by scale) and no. of beneficiaries covered		
	Number of villages that have climate change action plans through Proklim	Output 3.2. Strengthened capacity of national and subnational stakeholders and entities to capture and disseminate knowledge and learning	3.2.2 No. of tools and guidelines developed (thematic, sectoral, institutional) and shared with relevant stakeholders		
Establishmented of Multi- Stakeholder elaboration Action and policy support in response to the impacts of climate change	Number of cross sectoral government policy or program support	Output 4: Vulnerable development sector services and infrastructure assets strengthened in response to climate change impacts, including variability	4.1.1. No. and type of development sector services modified to respond to new conditions resulting from climate variability and change (by sector and scale)	179,821	
	Number of knowledge products disseminated with relevan topic of climate change	Output 3.1: Targeted population groups participating in adaptation and risk reduction awareness activities	3.1.1 No. of news outlets in the local press and media that have covered the topic		
	Improved management of environmental services in response to climate change based on Ecowisata	Output 5: Vulnerable ecosystem services and natural resource assets strengthened in response to climate change impacts, including variability	5.1. No. of natural resource assets created, maintained or improved to withstand conditions resulting from climate variability and change (by type and scale)		

Component budget	Personal	Comsumable	Equipment	Transport Vechicle	Consultancy/ Trainer/Expert	Contractor and Service provider (Physical Development)	Maintenance Cost	Monev	Training	Total cost
Outcome 1	19,514	7,697		13,534	7,448		68,966		414	117,572
Outcome 2	67,493	82,379		30,552					7,517	187,941
Outcome 3	148,579	68,400	10,345	98,269					207	325,800
Outcome 4	29,292	28,400	3,356	28,236	35,034	13,423		11,678	30,403	179,821
Project Execution costs, (vehicle, salaries, M&E, general secretariat services, Coordination fees, Stake holders Meetings,)	52,349		7,315	4,832	1,208		3,866	6,040		75,611
Administrative Cost	83,758									83,758
Institution cost										-
			]	lotal Fund Requ	iest					970,503

# G-D. Include a detailed budget with budget notes, a budget on the Implementing Entity management fee use, and an explanation and a breakdown of the execution costs.

### **H.E.** Include a disbursement schedule with time-bound milestones.

Project Objective/Component	Time - bound milestones disbursement Schedule per objective - Costs in USD			er objective -
	Year 1	Year 2	Year 3	Total
1.1 There is a map of the catchment				
area that adapts to migration patterns				
and fish seasons	19,054			19,054
1.2. Fisherman are able to identify				
and develop new fishing spots				
through fish apartments	95,362			95,362
2.1 Increasing the capacity of				
knowledge and skills of vulnerable				
groups in managing coastal livelihood				
sourcesThere is an increase in the				
encroachment of Floating Nets	06 795			06 795
managed by vulnerable groups- 2.2 Increased capacity in accessing	96,785			96,785
guality food and added value to				
fishery products through Coastal				
Food Houses Managed Coastal Food				
House System by Women's Groups				
which become food centers and				
processing of production products	86,111			86,111
3.1 9 group fishermen increase capacity	00,111			00,111
in terms of institutional and sustainable				
coastal ecosystem management		164,725		164,725
3.2 100 communities in each village		. , .		- / -
increase knowledge and awareness of				
the impacts and adaptation strategies of				
climate change and disaster				
emergencies		109,644		109,644
3.3 Formation of coastal youth cadres		42,685		42,685
4.1 Registration of 3 villages as Proklim		12,000		12,000
villages			21,141	21,141
4.2 The preparation of village action				
plans/policies in an effort to adapt to				
climate change			5,839	5,839
4.3 Managed coastal environmental				
services through coastal tourism villages			41,322	41,322
4.4 The establishment of a commitment				
to the support of stakeholders in climate			10.000	10.000
change adaptation efforts			18,936	18,936
4.5 Managed project knowledge products as a form of dissemination of				
climate change adaptation	17,248	17,248	75.034	109,530
	17,240	17,240	75,034	109,550
Administrative Cost	27,919	27,919	27,919	83,758
Institution Administrative Costs	30,080	22,765	22,765	75,611
Total Fund Request		22,705		
rotari and riequest	372,560	384,987	212,956	970,503

### PART IV: ENDORSEMENT BY GOVERNMENT AND CERTIFICATION BY THE IMPLEMENTING ENTITY

**A.** Record of endorsement on behalf of the government² Provide the name and position of the government official and indicate date of endorsement. If this is a regional project/programme, list the endorsing officials all the participating countries. The endorsement letter(s) should be attached as an annex to the project/programme proposal. Please attach the endorsement letter(s) with this template; add as many participating governments if a regional project/programme:

A. Aco Takdir, S.Sos., M.Pd. Kepala Dinas Lingkungan Hidup Provinsi Sulawesi Barat	July 14 2022
H.A. Achmad Syukri, SE., MM Bupati Majene	July 12 2022
Ir. Hj. Ichwanti, M.AP. Kepala Dinas Kelautan dan Perikanan Kabupaten Majene	July 12 2022

**B.** Implementing Entity certification *Provide the name and signature of the Implementing* Entity Coordinator and the date of signature. Provide also the project/programme contact person's name, telephone number and email address

I certify that this proposal has been prepared in accordance with guidelines provided by the Adaptation Fund Board, and prevailing National Development and Adaptation Plans (.....list here....) and subject to the approval by the Adaptation Fund Board, <u>commit to implementing the project/programme in</u> <u>compliance with the Environmental and Social Policy and the Gender Policy of the Adaptation Fund</u> and on the understanding that the Implementing Entity will be fully (legally and financially) responsible for the implementation of this project/programme.

Name & Signature	
Implementing Entity Coordinator	
Date: (Month, Day, Year)	Tel. and email:
Project Contact Person:	
Tel. And Email:	

MINISTRY OF ENVIRONMENT AND FORESTRY DIRECTORATE GENERAL OF CLIMATE CHANGE Manggala Wanabara Baatiing Blook VII. 12th Floor, Jalan Gater Saturto – Senayan, Janutra 12370 Pharte =42.23 5730144 Fax., 1=62.25 5730191 Wropite =http://GiproprimeshWigs.id

Out Ref. Attachments : Subject

Jakarta & August 2022

To: The Adaptation Fund Board c/e Global Environment Facility Mail stop: N 7-700 1818 H Street NW Washington DC 20433, USA

J. 283/18-11A-9111991-018/2005

Letter of endorsement

Dear Board Member,

Desclorate General of Climate Change Ministry of Environment and Forestry as the National Designated Authority of Adaptation Fund in Indonesia through Kemilitaan - Parinership for Governance Reform as the National Implementing Entity, have received and appraised 37 incoming concept notes.

After a thorough assessment process of the incoming concept notes, we come to the decision that the following 10 (en) concept notes from 10 (ten) different organizations have met and are in accordance with the national provides in the implementation of adaptation programs and activities to increase adaptive capacity and to reduce the impact and risks of climate change in vulnerable regions in Indonesia:

- Yapeka: Ecosystem-baked Adeptation to Support Climate Resilience in Coastal and Small Islands of Rote Ndao and Sabu Rajua Districts in the Savu Sea 1.
- 2. TLKM: Susteinable Landscape Governance: Towards Climate Resilience of Community in Tempe Lake Eccaystem
- 3. KAPASITAS, Adaptation to climate change through integrated forest management and sericulture business to achieve ecosystem resilience to food security for the Lake Tempe Catchment Area Community
- 4. Garis Biru, Strengthening the Adaptive Capacity of Coastal Village Communities in Supporting Food Security as a Response to Climate Change Through Statisticider Elaboration Actions in West Subawesi Province.
- Sayogyo Institute: Collaboration for the Conservation of Cimandin WatershedLandscapes through the Potential of Silvopasture and Community Agrolorestry
- 6. KOAKSE Building Climate Resilient District in Indonesia: Case of Sigi District KEMITRAAN; Village Based Coestal Adaptation and Resilience in Lombok Province of 7. West Nusa Tenggara
- HUMA: Change Climate and Adaptation in the Buffer Area of the New National Capital
   Mitra Akei; Increasing the resilience of smallholders from climate impacts through Smart
- Agriculture based on Livel/hood Diversification in Indonesia 10. KUAT (KARSA); Strengthening Community Adaptation toward Climate Change trough PiolOim in Ecoregion Neck of Sulewesi Island

With this consideration, and in my capacity as the National Designated Authority of Adaptation Fund in Indonesia, I recommend the above proposels be granted support from the Adaptetion Fund Board. All those programs will be executed by each of the automitting critics under the supervision of Kemitraan - Partnership for Governance Reform.

Sincerely jours,

1

Laksmi Dhewanthi Director General of Climate Change Ministry of Environment and Forestry as Indonesia Designated Authority of Adaptation Fund

Copy to: Kembaan (Parthership Governance Reform in Indonesia)





### **Endorsement Letter**

### Dinas Kelautan dan Perikanan Kabupaten Majene

PEMERINTAH KABUPATEN MAJENE 0 DINAS KELAUTAN DAN PERIKANAN mul Yuni Ne 26 Yh: 1422 27353 Fax. 0172-21489 Magnus 81413 10-16

> SUBAT RESORDEDAS! Manuer: 045.11312 /2022

them may be handle tangen at boosth and

Tres. TO MANY MANY AND A 10.00 1965103# 100303 3 0 53 Parametrical: Printing United Main, W/c. i negada Dittan Jalueben Unit Keep. Prosentrult Extrapatore Majour Instantal. Stress Reterrori Jan Philaean Kab. Majebe

Mexterings Reissendari dan Dahangan Presis leputa "Referent Community Possibilies 8077 wings implage yang akti brings iti hidan Subwesi dengat Konam tethakar Prinkersingnam Wasyamkan dan Memiliki Net Manyarakat Salawerd Mamilei dan Sejainen dalam Programm Sunterdays Alam woorn Distribution. Disease west for mengephase United Al Kabupaten Higerin, wilagai adaat tegaran pada Propinsian Novel Adaptan Persiadan Belos minum Titter Tragaatee Kepestias Harrarshat Posisis datas Adaptast Perubatas Dilas Pada Nelayan Maangle dan Magean" yong akan didainan melaksi "Masawantaan Garle Birr" astagel inorthume insection outs Londage Mannest Dependence (ICP).

Demission Scott Interemption ini Lanca's diganalities inflagationes mentions.



Pemerintah Kabupaten Majene a.n. Bupati Majene

DOWNLING THE OWNER

IS A ACCRAFT/THE HE AM

Yana



Barat



Dinas Lingkungan Hidup Provinsi Sulawesi



### MINISTRY OF ENVIRONMENT AND FORESTRY DIRECTORATE GENERAL OF CLIMATE CHANGE

Manggala Wanabakti Building Block VII 12th Floor, Jalan Gatot Subroto – Senayan, Jakarta 10270 Phone +62 21 5730144 Fax. : +62 21 5720194

Website : http://ditjenppi.menlhk.go.id

email : tusetditppi@gmail.com;

Our Ref. : S. AA1/PP1/AP1/FUN-0/10/2023

Subject : Endorsement to the concept note Strengthening the Adaptive Capacity of Coastal Village Communities in Supporting Food Security as a Response to Climate Change Through Stakeholder Elaboration Actions in West Sulawesi Province Jakarta, 24 Oktober 2023

Attention to:

The Adaptation Fund Board Secretariat c/o Global Environment Facility Mail stop: N 7-700,1818 H Street NW Washington DC 20433 USA email: afbsec@adaptation-fund.org

Dear The Adaptation Fund Board,

I am writing to you in conjunction with the Concept Note "Strengthening the Adaptive Capacity of Coastal Village Communities in Supporting Food Security as a Response to Climate Change Through Stakeholder Elaboration Actions in West Sulawesi Province". The concept note has been reviewed and revised according to your suggestion and KEMITRAAN as NIE is resubmitting the concept note for your review.

With the consideration and in my capacity as The National Designated Authority of Adaptation Fund in Indonesia, I recommend the above concept note to be granted support from the Adaptation Fund Board.

Thank you for your attention and further cooperation.

Sincerely yours,

Laksmi Dhemanthi Director General for Climate Change As National Designated Authority for Adaptation Fund Indonesia

Copy to: Kemitraan (Partnership Governance Reform in Indonesia) as NIE AF in Indonesia



**Project Formulation Grant (PFG)** 

Submission Date: August 8, 2022

Adaptation Fund Project ID: Countryles: Indonesia Title of Project/Programme: Strengthening the Adaptive Capacity of Coastal Village Communities in Supporting Food Security as a Response to Climate Change through Stakeholder Elaboration Actions in West Sulawesi Province, Type of IE (NIE/NIE): NIE Implemented Entry

Implementing Entity: Kemitraan – The Partnership for Governance Reform Executing Entity/es: KONSORSIUM GARIS BIRU (BLUE LINE)

### A. Project Preparation Timeframe

Start date of PFG	1 September 2022	
Completion date of PFG	30 November 2022	

### B. Proposed Project Preparation Activities (\$)

Describe the PFG activities and justifications:

List of Proposed Project Preparation Activities	Output of the PFG Activities	USD Amount
Data collection for baseline and analysis for each component	Collected data required to set up the basis for argument formulation and programme justification in the proposal	\$ 13,793
Travel meetings required for data collection and consultation	Confirmation of assumptions and situation on the ground before programme document finalized	\$ 12.931
Expert hiring for proposal writing	Assist Kemitraan in writing and use of collected baseline data to justify programme and enhance the proposal	\$ 19.655
Focus Group Discussion with Multistakeholders	To receive feedback and input on the Goal, Objective, Outcome and Output of the proposal which to be submitted to AF, so as to ensure it is in line with the national programmes and strategies of climate change adaptation	\$3.621
Total Project Formulation Grant	-	\$ 50.000

### C. Implementing Entity

This request has been prepared in accordance with the Adaptation Fund Board's procedures and meets the Adaptation Fund's criteria for project identification and formulation

Entity Coordinator, IE Name	Signature	Date (Month, day, year)	Project Contact Person	Telephone	Emal Address
Laode M. Syarif, KEMITRAAN	-f-s	08 August 2022	Dewi Rizki	+6221- 22780580	dewirizki@kemitraan.orud

### Annex 2. ENVIRONMENTAL AND SOCIAL MANAGEMENT FRAMEWORK (ESMF) DOCUMENT

A. Summary description of the project/programme

The project is titled "Strengthening the Adaptive Capacity of CoastalVillage Communities in Supporting Food Security as a Response to Climate Change Through Stakeholder Elaboration Actions in West Sulawesi Province".

The objectives of this project are **Strengthening the Adaptive Capacity of CoastalVillage Communities in Supporting** FoodSecurity as a Response to Climate Change Through Stakeholder Elaboration Actions in West Sulawesi Province.

### Goals:

- 1. Strengthening food security and livelihoods for coastal communities in the face of climate change
- 2. Capacity building of coastal community groups in climate change adaptation strategies
- 3. Strengthening the collaboration of coastal communities and stakeholders in climate change adaptation actions

B. Screening and categorization,

Risk category	Level of risk	Risk Management
Access and Equity	Low-Moderate	<ul> <li>The process of determining beneficiaries will be carried out in an open and participatory manner</li> <li>Stakeholders Mapping</li> </ul>
Marginalized and Vulnerable Groups	Low	<ul> <li>Social inclusion on the resource management and activity implementation</li> <li>Sensitivity of the activity impacts to beneficiaries of the vulnerablegroups</li> </ul>
Gender Equality and Women's Empowerment	Low	<ul><li>Workshop and training activity for women's and youth groups</li><li>Gender mainstreaming in all activitiy by 30% women enggaged andparticipated</li></ul>
Core Labour Rights	Low	<ul> <li>Mapping and identification of catchment areas and installation of fish apartments are carried out in a participatory manner. there is a risk of accidents arising from bad weather, insufficient safety equipment, inadequate fleet. These risks will be anticipated through good preparation</li> </ul>
Conservation on Bilogical Diversity	Low	<ul> <li>Encourage village officials and the community to carry out the process of issuing village regulations related to biodiversity protection through socialization of Biodiveristy Protection Village Regulation Urgency. For example, turtle protection regulations in Tonyaman Village.</li> </ul>
		Fascilitating the Village Regulation Making Process of Biodiversiity Protection
		<ul> <li>Fascilitating the process of UKL-UPL for Climate Adaptive Tourism Development document issuing.</li> </ul>

Environmental and Social Management Plan (ESMP)				
Environmental and Social	No further assessment	Potential impacts and risks – further assessment and management required for		
principles	required for compliance	compliance		
Adaptation Fund Policy				
Compliance with the Law	The project implementation will ensure that all activities comply with the law, and in principle, the project implementer will ensure that all licensing components follow the applicable regulations. Every permit will follow the regulations written in Part II - D & E on this project concept note. Therefore, there are no risks and negative impacts arising from the project, <b>so no further assessment is required</b>			
Access and Equity		<ol> <li>At the output of the catchment area map and the new catchment area through the apartment can be fully accessed by fishermen. The potential risk that will occur is competition for fishing with large fishermen or industry in the catchment area</li> <li>there is a limited number of floating net cages in each village which is adjusted to the ecosystem conditions. This risks causing social jealousy from people who are not the direct beneficiaries. open arrangements are needed regarding the appropriate beneficiaries</li> <li>There is a risk that fishermen depend on traders in the form of debt or something like that. This has the risk of reducing fishermen's participation in food home development activities and product diversification</li> </ol>		
Marginalized and Vulnerable Groups	Further assesment is needed	The project that will be implemented will not harm vulnerable groups in fact this project will target vulnerable groups as direct beneficiaries. However, there is no detailed data on vulnerable groups at the target locations. For this reason, <b>further assessment is required</b>		
Human Rights	The project will respect and, if possible, promote international human rights. Promoting human rights will be achieved by creating awareness with everyone involved in the project, including planning, implementation, monitoring, and evaluation. The International Declaration of Human Rights became the guiding principle for the entire project. <b>So, it does not require</b> <b>further assessment of compliance</b>	None		
Gender Equality and Women's Empowerment	Further compliance assessment is needed	The project is designed to comply with the principles of gender equality. Men and Women will certainly have the same opportunity to be involved in the project. Each project structure and activity carried out will involve as much as 30%. Women's empowerment will have its own activities that have been designed in the project. However, it is very important to know to what extent women's groups have been involved in empowerment programs implemented by local governments and to what extent women's groups have been involved in decision-making processes at both the family and village levels. <b>So, further compliance assessment is required.</b>		
Core Labour Rights		<ul> <li>The proposed project will meet the required work standards determined by international and national standards. The ILO labor standards are stated in the Declaration of Principles and Fundamental Rights and Rights in 1998. Meanwhile, the National standards follow the fulfillment of rights for workers such as health insurance, work safety, and others. Thus, the project will incorporate the core ILO labor standards in the design and implementation of the project or program and create awareness among all involved on how these standards are applied. Apart from that, this project will also follow Law No. 11 of 2020 concerning Cipta Kerja, which includes how employment is regulated.</li> <li>Mapping and identification of catchment areas and installation of fish apartments are carried out in a participatory manner, there is a risk of accidents arising from bad weather, insufficient safety equipment, inadequate fleet. These risks will be anticipated through good preparation</li> </ul>		

Indigenous Peoples	The proposed project in the target location does not have any indigenous	None
	peoples, so no further assessment is required	
Involuntary Resettlement	In the target location project, there are no activities to move houses, loss of	None
	assets or access that lead to sources of income or livelihoods of the	
	community, public facilities. So, no further assessment is required.	
Protection of Natural Habitats		Installation of fish apartments and mapping of fishing areas will be adjusted to the conditions
		at the project site, including suitability for protected areas. This project requires an
		assessment of the suitability of marine protected areas and fishing areas in accordance with
		applicable regulations.
Conservation of Biological		Coastal resilience with this proposal
Diversity		the program not only focuses on human resilience, but also considers appropriate biodiversity.
Diversity		Potential risks:
		- At the target location of the project in one village, namely Tonyaman Village, it is very famous
		for the potential for turtle conservation, this is very important to ensure biodiversity protection
		to the community.
		- The environment and ecosystem towards the construction of tourist facilities in the village
		area will become tourism.
		Requirement:
		<ul> <li>It is necessary to strengthen socialization at the village level or the village government must have illustrated by the socialization of the social strength of the social strength of the social strength of the social strength of the social strength of the social strength of the social strength of the social strength of the social strength of the social strength of the social strength of the social strength of the social strength of the social strength of the social strength of the social strength of the social strength of the social strength of the social strength of the social strength of the social strength of the social strength of the social strength of the social strength of the social strength of the social strength of the social strength of the social strength of the social strength of the social strength of the social strength of the social strength of the social strength of the social strength of the social strength of the social strength of the social strength of the social strength of the social strength of the social strength of the social strength of the social strength of the social strength of the social strength of the social strength of the social strength of the social strength of the social strength of the social strength of the social strength of the social strength of the social strength of the social strength of the social strength of the social strength of the social strength of the social strength of the social strength of the social strength of the social strength of the social strength of the social strength of the social strength of the social strength of the social strength of the social strength of the social strength of the social strength of the social strengt of the social strength of the social strength of the social</li></ul>
		have village regulations to maintain the potential of sea turtles.
		- Every development of tourism development in the coastal area is important to have a UKL-
		UPL document
Climate Change	The proposed project does not add to its positive contribution to climate change;	None
	precisely through this program's so that communities can adapt to the impacts of	
	current climate change. So, there is no further assessment	
	required	
Public Health	There is no risk to public health from program. Program activities will continue to	•
	be sure not to put public health and safety in danger state by following the	
	relevant applicable Law and regulation.	
	No further assesment required	
Physical and Cultural Heritage	The proposed project poses no threat to physical and cultural heritage in any	None
,	selected communities being targeted. so no further assessment is required	
Lands and Soil Conservation	In the implementation of the project there are no activities that damage soil	None
	conservation, damage underwater ecosystems, even this project will improve	
	marine ecosystems. so no further assessment is needed	

#### Annex - 3

### THE ADAPTATION FUND GENDER POLICY

The IE should consult with stakeholders throughout all stages of the project/programme cycle in a gender responsive and gender equal way. Such gender-informed participatory methods are necessary to tackle the key challenge of underrepresentation of either womenor men in consultation throughout all stages of the project/program cycle. Facilitating and actively supporting the increased participation of women as important stakeholders guarantees the inclusion of their often overlooked needs, concerns and abilities in project/programme planning, implementation and monitoring and evaluation.

The following list details some concrete principles, suggestions and recommendationson how gender-responsive participation and consultation can be ensured:

- Consider consulting with male and female beneficiaries/stakeholders bothseparately and in mixed groups.
- The time and location of consultation meetings is crucial.
- · Consider appropriate ways of communication.
- Consider setting minimum quota and progress targets for the participation of womenand men in consultation meetings, workshops, or trainings.
- Consider appropriate meeting formats.
- Make a targeted effort to include national women's machineries in consultation efforts such as specialist government ministries for women and youth and gender equality agencies and not just the Designated Authority (DA).

In line with the AF Gender Policy mentioned above and their respective updates, the Safeguards + Gender Management System and the AF Gender Strategy which requires a gender analysis to be carried out in the early, project preparation stage to identify the potential to promote gender equality and the risks to be avoided or at least reduced throughcertain steps.

The results and recommendations of this analysis are directly considered for the objectives, indicators, methodological approach and system of monitoring project results.

The Gender Assessment Methodology

The implementation of the Gender Assessment (GA) and Gender Action Plan (GAP) uses the following methodology and stages:

 Review of all relevant project documentation, including documentation of regulations andstandards to which the project must comply;

- Secondary analysis (existing documentation);
- Information gathering and stakeholder consultation and the three target areas identified by the project and preparation of a stakeholder engagement report;
- Analysis of primary data from the stakeholder engagement process;
- Preparation of GA and GAP.

Stakeholder engagement procedures are carried out after reviewing project documentationand analysis of secondary data. Stakeholder involvement is used as a tool for identifying and mobilizing stakeholders in project implementation. This framework is used to build a transparent two-way Communication/Dialogue between the project and stakeholders (central and local government, individuals, associations, groups), conveying a strong commitment to the Institution as well as stakeholders in understanding and managing needs, interests, fears , and the motivation of stakeholders. Stakeholders, and anticipate potential negative responses from women and men and provide mitigation measures. The objectives of the stakeholder consultation are defined as follows:

- 1. Introducing the project;
- 2. Identification of impacts and mitigation from a stakeholder perspective;
- 3. Understand stakeholder suggestions and concerns; Gain an initial understanding of the barriers to proenvironmental behavior (what drives current behavior and how communities around watersheds may be motivated to change behavior regardless of logging activities) and an understanding of the socio-economic, cultural and gender barriers associated with the use of stoves and alternative fuels (eg is there a preferencefor cooking with firewood and what is driving behavior change);
- Assessment from a gender perspective on the level of population participation in decision-making on community issues and think of effective ways to improve it;
- 5. Estimation of concern for climate change that occurs and ways to mitigate climate change.
- Assessment of the gender composition of the two departments/agencies of the Ministry of Environment, Forestry and the Ministry of Women's and Children's Empowerment.

### Gender analysis in Project Location

In general, at project locations, the roles of women and men are still in an unfair condition. Women are under pressure and dependent on men, from the aspect of sources of income, household decisions and public space, especially development. The active involvement of women only occurs in social spaces that are similar "gotong royong", social gathering and recitation.

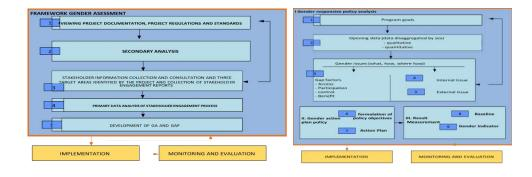
In terms of capability, women tend to be lower, this can be seen from the level of education between men and women. The number of women in coastal communities who have completed high school education is lower than that of men. There are 26 members of the "Bahari Indah" women's group, and only 3 female members have a high school education, 9 women have junior high school education and 15 women have only graduated from elementary school. This resulted in the majority of women not having the educational capital to compete.

In addition, another pressure experienced by women is early marriage which always places women as objects. In general, West Sulawesi is a province with a high rate of early marriage, which is generally experienced by women. Generally, this marriage is experienced by women to get the family out of the poverty chain, with the hope that men as new family members will act as a new source of income. Therefore, education for women is not considered important to get to a higher level.

In fishermen's households in the community at the project location, there is a division of roles between men and women. However, the distribution of these roles has not shown equality, women are still dependent on men, especially in terms of sources of income. Men take full control of fishing activities, including assets. The division of roles between wife and husband is clearly visible, where the sea is the realm of men's work. The main activity of men is fishing. After getting the results, it is usually the woman or wife who sells the catch. During the period when the husband is at sea, the wife stays at home all day taking care of domestic affairs. From the aspect of benefits, it has been felt between women and men. Household income results are discussed to meet family needs evenly.

In public space, women's role is usually in social activities, such as social gathering, recitation and "Gotong Royong". Active involvement in the development process is still relatively low. The role of women is often associated only with the provision of consumption for village meetings and administration.

This project will ensure active involvement and equality between men and women, so that the benefits of the project can be felt fairly and equally. Therefore, as an effort to ensure equality between men and women, an in-depth gender assessment is needed at the project site.



### Annex 4 Consultative Process

No	Stakeholder	Topic Consultation	Output	Conclusion
1	BAPPEDA (Development Planning Agency at Sub- National Level) Provinsi Sulawesi Barat - 21/07/2022	<ul> <li>To obtain information about the plans of the government in response to climate change adaptation, especially for coastal village communities in West Sulawesi Province</li> <li>To obtain data and information about the coastal area management area in West Sulawesi.</li> </ul>	<ul> <li>Confirmation of approval and support by the governor of West Sulawesi regarding the draft proposal to be submitted.</li> </ul>	<ul> <li>The Blue Line Consortium obtained substantial information from BAPPEDA of West Sulawesi Province and is committed to supporting this activity.</li> </ul>
2	Head of the Department of Environment and Head of the Department of Fisheries and Maritime Affairs of West Sulawesi Province 7/07/2022:	<ul> <li>To inform about the intention of the Blue Line Consortium to make several locations in the province of West Sulawesi as locations for climate change adaptation projects funded by the Adaptation Fund.</li> </ul>	<ul> <li>Guiding the consultation process carried out in involving the district government and multistakeholders; with BAPPEDA West Sulawesi.</li> </ul>	<ul> <li>The Head of the West Sulawesi Province Environment and Maritime Affairs and Fisheries Service fully understands and supports the concept of the Blue Line Consortium's climate change adaptation proposal for the Adaptation Fund with a focus on strengthening climate resilience in coastal villages in West Sulawesi.</li> </ul>
3	Head of Maritime Affairs and Fisheries Service, Majene Regency, West Sulawesi - 20/06/2022	<ul> <li>To inform about</li> <li>the intention of the Blue Line Consortium to make</li> <li>the location of a coastal village in Majene Regency</li> <li>a project location for a climate change adaptation</li> <li>project funded by the Adaptation Fund</li> <li>To obtain data, information and also</li> <li>initiatives that have been carried out in</li> <li>climate change adaptation in Majene</li> <li>Regency.</li> </ul>	<ul> <li>Maritime Affairs and Fisheries Office of Majene Regency assisted the Garis Biru Consortium in obtaining approval regarding the support of the proposal concept for submission of proposals to the Adaptation Fund</li> </ul>	<ul> <li>The activities that will be proposed in the draft proposal must be synergized with the programs and activities that will be implemented by the Regional Government of Majene Regency.</li> </ul>
	Bupati Majene (periode 2021- 2024) – 11/07/2021:	<ul> <li>Obtain formal approval from the District Head of Majene for the draft proposal submitted by the Blue Line Consortium through Kemitraan.</li> </ul>	<ul> <li>In principle the District Head understands well and provides official support and fully supports the concept of a climate change adaptation proposal from the Blue Line Consortium for submission of a proposal to the Adaptation Fund.</li> </ul>	<ul> <li>Approval by the District Head of Majene for the Blue Line Consortium proposal concept through Kemitraan and his support for project development and implementation.</li> </ul>
	Head of the "Bahari Indah" Business Partner Group in the Village of Tonyaman - 4/06/2022	<ul> <li>To obtain information on the conditions of social, gender, cultural and community institutions in the village</li> </ul>	<ul> <li>A clearer picture of the condition of the village area.</li> <li>The division of the roles of men and women in coastal communities</li> <li>Information about business group activities carried out by fishermen's wives in the village of Tonyaman.</li> </ul>	<ul> <li>Direct observation in the Tonyaman village area</li> <li>Village community support for the Consortium's activity plan for village communities.</li> </ul>
	Head of the Turtle Friends Community 5/06/2022	<ul> <li>To obtain information about the impact of climate change, especially on Mampie Beach, Galeso Village; activities that have been carried out, both in collaboration with the government and CSOs; mitigation activities; conditions of affected communities, especially in the coastal area of Galeso village, Polewali Mandar district.</li> </ul>	<ul> <li>Based on monitoring, from 2000 - 2022 there has been a change in the coastline as a result of abrasion on the Mampie beach, the worst abrasion occurred in 2013 and so on until now.</li> <li>Mampie Beach is a turtle nesting habitat but abrasion that has occurred over the past two decades has resulted in a decline in turtle nesting habitats from year to year</li> </ul>	Direct observation in the Galeso village area which was affected by abrasion.     Support from the Galeso village community and the Sahabat Turtles Community for the planned activities by the Blue Line Consortium.